## Snitterfield Neighbourhood Development Plan 2016–2031



Pre-Submission Consultation May 2016



The Obelisk, Welcombe Hills. Photo: Claes Martenson

## List of Contents

	Introduction	page	3
2	The Neighbourhood Development Plan	page	4
3	History and Future	page	6
4	Village Character Appraisal	page	8
5	Vision Statement	page	14
6	Housing	page	15
	HT Village Boundary	page	16
	H2 Prioritising the Use of Brownfield Land	page	16
	H3 Use of Garden Land	page	17
	H4 Affordable Housing	page	17
	H5 Market Housing Mix	page	18
7	Economy	page	19
	ECON1 Protecting and Supporting Existing Employment Sites	page	19
	ECON2 Promoting New Employment Opportunities	page	20
8	Built Environment	page	21
	BEI Responding to Local Character	page	21
	BE2 Effective and Efficient Use of Land	page	22
	BE3 Neighbourhood Design Guidelines	page	23
	BE4 Designing out Crime	page	24
	BE5 Lighting	page	24
	BE6 Parking	page	24
	BE7 Preservation of Heritage Assets		25
	BE8 Agricultural Land	page	26
		page	26
	BE9 Replacement Dwellings	page	28
	BE10 Conversion and Reuse of Buildings	page	
	BEII Empty Homes and Spaces	page	27
9	Natural Environment	page	28
	NE1 Protection of Sites of Special Scientific Interest and Local Nature Reserve	page	29
	NE2 Protection of Natural Features and Other Areas of Rich Biodiversity	page	32
	NE3 Biodiversity and Protection of Individual Species	page	34
	NE4 Designated Local Green Spaces	page	35
	NE5 Landscapes, Vistas and Skylines	page	36
	NE6 Ecological Surveys	page	36
	NE7 Renewable Energy	page	37
10	Infrastructure	page	38
	INI Infrastructure Criteria	page	38
	IN2 Drainage and Flooding	page	39
	IN3 Highway Safety	page	41
	IN4 Learning and Education	page	42
П	Amenities, Leisure and Wellbeing	page	43
	ALWI Protecting and Enhancing Existing Community Facilities	page	44
	ALW2 Protecting and Enhancing Existing Green Open Spaces	page	45
	ALW3 Encouraging Safe Walking and Cycling	page	45
	ALW4 Sports and Recreation	page	46
	ALW5 Allotments	page	46
		۲"60	
12	Specific Site Allocations	page	47
	SSAT Snitterfield Sports Club	page	47
	SSA2 Land Adjacent to Telephone Exchange, Bearley Road		49
	JOAZ LANU AUJACENT TO TETEPHONE EXCHANGE, DEARNEY KOAO	page	77

## List of Appendices

I	List of Community Assets and Listed Buildings	page	51				
2	Natural Environment – SSSIs	page	52				
3	Natural Environment – Ecosites	page	55				
4	Natural Environment – Native Trees and Hedges	page	55				
5	Natural Environment – Recorded Bird Species	page	56				
6	Clubs and Organisations	page	58				
List of Figures							
I	Snitterfield Neighbourhood Area Boundary	page	5				
2	Snitterfield Appraisal Map	page	9				
3	Village Boundary	page	15				
4	Market Housing Preferences	page	18				
5	Snitterfield Conservation Area and Listed Buildings	page	25				
6	SSSIs, LNR, Ecosites and Public Footpaths	page	30				
7	Local Green Spaces	page	35				
8	Environment Agency Plan	page	40				
9	Snitterfield Sports Club	page	48				
10	Land Adjacent to Telephone Exchange	page	49				

## I Introduction

This Neighbourhood Development Plan aims to make Snitterfield and the parish of Snitterfield an even better place to be, now and for future generations. It will cover a 15 year time period with a review every 5 years. It covers the period 2016 to 2031, the same as Stratford District Council's Core Strategy.

The Neighbourhood Development Plan process enables communities to better shape the place they work and live, to inform how development takes place and help influence the type, quality and location of that development, ensuring that change brings with it local benefit.

The community of Snitterfield has a strong history of taking local decision-making into its own hands.

In 2000 Snitterfield developed a Village Design Statement followed by a Snitterfield Parish Plan in 2006.

Both of these documents were created by groups of residents following extensive consultation and public meetings. The Village Design Statement is a Supplementary Planning Guidance note and details the character, settlement patterns, buildings and open spaces as well as laying out Design Guidelines.

The Parish Plan of 2006 set out a vision for the future development of the community and how that might be achieved. It consolidated and documented the information obtained from the Parish Appraisal of 2002 and laid out opportunities and threats to the community. It also set out a 10 year action plan covering Facilities, Infrastructure, Environment and Development.

This new Neighbourhood Plan builds on the guidelines and recommendations of the previous plans, adding updates and new elements based on community consultation.

Neighbourhood planning now provides an opportunity for the community to have a real say over local decision-making, to achieve its long-standing goals through the planning system and address the challenges and opportunities facing the future vitality of the parish.

The Neighbourhood Development Plan is based on extensive research and influenced by robust engagement with the local community. Once the plan is adopted, following a referendum held for electors in the Neighbourhood Area, it will have very significant weight in the determination of planning applications.

## 2 The Neighbourhood Development Plan

A Neighbourhood Development Plan is a recent addition to the planning process, established under the Government's Localism Act 2011. This became law in April 2012, and aims to give local people more say in the future of where they live.

Once approved under the local referendum, this Neighbourhood Development Plan will be adopted by Stratford-on-Avon District Council (SDC). The Plan will be used when determining planning applications in Snitterfield Parish.

The Neighbourhood Development Plan will become part of the statutory Development Plan alongside SDC's Core Strategy when it is finally adopted.

For Snitterfield, this is a great opportunity for local residents in the village to decide how the village should evolve in the years up to 2031. The Plan contains the vision for Snitterfield that was developed through consultation with the local community and key stakeholders, and sets out clear planning policies to realise this vision.

This Neighbourhood Development Plan is in general conformity with existing strategic local plan policy<sup>1</sup>, and takes account of Stratford-on-Avon District Council's emerging Core Strategy<sup>2</sup>. Following the conclusion of examination hearings in January 2015, the Inspector published his Interim Report<sup>3</sup> and the council subsequently published modifications to the Core Strategy<sup>4</sup>. This Plan has had regard to the latest advice from the Inspector and the emerging Core Strategy. This allows the village to develop through steady but moderate growth, meeting the housing needs of the community while at the same time preserving the importance of the Green Belt, rural landscape and numerous heritage assets. It also considers the infrastructure needed to support such growth.

A Neighbourhood Development Plan must have appropriate regard to the National Planning Policy Framework (the Framework) and related Planning Practice Guidance. This Plan will demonstrate how the sustainability objectives of the Government are implemented through local policies.

The Stratford-on-Avon District Design Guide and the Landscape Sensitivity Study 2012 also provide essential guidance along with the evidence in the emerging Core Strategy.

<sup>&</sup>lt;sup>I</sup> Stratford-on-Avon District Local Plan Review 1996-2011 (adopted July 2006)

<sup>&</sup>lt;sup>2</sup> Core Strategy Proposed Submission Version June 2014

 $<sup>^{\</sup>scriptscriptstyle 3}$  Interim Conclusions March 2015

<sup>&</sup>lt;sup>4</sup> Interim Adopted Core Strategy Proposed Modifications June 2015

On the 13 January 2014, Stratford-on-Avon District Council approved the Neighbourhood Area which our plan will cover. The Neighbourhood Area is the same as the Parish of Snitterfield.

#### 2 hm Lowerhouse Wolverton Langley Green Fm 14 2 Songår Grange North Luscombe 4 Fm Shechour Hill 6 0 Heatt Lodge 68. 5 Matrawa CHA Oak Pigeon Clump Green Hill Cemy words - 93 Fm Snitterfield ٨ High Close OF the Green Fm Gliding Club 97 D Wayfield Park Fm Ho aw Momi den Black Hill 8 Black ditow Ъ Hatol Comynsel 0 Fm 59 Spring a atton Bank 64 Fm Radcote S Singon Manor Wer Hotel Park 72 Mo Lower Fm Pleas A angle ingon Hatton Fm Lower Rock | 49 Ingon Welcombe Hills Country Park Ryon Hill We Manor Ho 36 Fm August Alveston Ho 0 West 4% Clopt HOL Bishopton . 0 CH Welcomb Ho P&F Oxstalls Alveston 30 (Hotel) SFm Clopton 2 r PH Tower Hemingthrd Ho 0 Lp45 41 Silv

## The Neighbourhood Area

Figure I The Neighbourhood Area

© Crown Copyright. All rights reserved. 0100030484

## 3 History and Future

#### History

Snitterfield lies below the northern rim of an ancient ridgeway, 6 miles south west of Warwick and 3 miles northeast of the market town of Stratford-upon-Avon. It is built along the course of the Bell Brook and Sherbourne Brook with development on both slopes, most of the village being at around 300 feet above sea level, 180 feet higher than Stratford Town.

Surviving land charters suggest that the Saxon settlement of Snitterfield was established on a wooded and watered site to the north of the ancient trackway (now known as Kings Lane) running from the west to a fordable crossing of the Avon. At least two centuries before, it was recorded in the Domesday Survey of 1086, with 480 acres of ploughed land and 12 acres of pasture. Progressive land clearance of the woodland forming part of the Forest of Arden to the north and introduction of the open field system of agriculture in the 12th century, led to an extension of housing from the primary nucleus. The ancient church of St James the Great still stands on its original site and the village is typified by linear development along the routes that run through the village.



St James the Great Church



The Old Cottage, Brookside PAGE 6 | PRE-SUBMISSION CONSULTATION

Here the landowners and tenant farmers, who in the early I 6th century included Richard Shakespeare, grandfather of the poet, his father John and Uncle Henry built their thatched houses. Development elsewhere was inhibited by the extensive private estate of the Snitterfield Manor of which the Park survives as an essential open space, still defined by its original boundaries and by the marshy, often flooded area alongside the brook, on the northern flank.

An Historic Environment Study<sup>5</sup> has been carried out and notes Snitterfield is thought to be early medieval in origin and is recorded as a pre-Conquest manor in the Domesday Survey of 1086. The study records areas of High Archaeological Sensitivity in the historic core of the village.

Thus was established the pattern of linear housing development, backed by open spaces, which is such an attractive visual feature of today's village.

The only major departure from this tradition was a compact estate of 84 houses erected by the Rural District Council in 1970 off the Wolverton Road.

More recently development has been typified by small scale developments of less than ten houses, generally in linear format, or individual houses. Two of the developments have been in the form of affordable housing schemes.



View 9 Snitterfield from the Norton Lindsey Road



View 10 The Park from the cemetery



View II Church Road

See Appraisal Plan

Village records, including the 17th and 18th century accounts of Church Wardens, Constables and Overseers of the Poor, paint a picture of a closely knit, self-reliant community, unusually generous in its treatment of the old and needy. The 18th century cottages built for them, although no longer owned by the parish, are still in use.

Over the last half century the Snitterfield landscape, along with other areas of Warwickshire, has been dramatically changed as a result of agricultural intensification. This has taken the form of the enlargement of fields by the removal of hedges, felling of trees, and the clearance of spinneys and woods to create more land for cultivation. The creation of the A46 Stratford-upon-Avon northern bypass, which lies just south of the village centre, has also had a dramatic effect on the village with an ever increasing volume of traffic through the village.

Snitterfield is a thriving community, with its heritage of a reasonably balanced social mixture of occupations, personal beliefs and interests, with a healthy mix of ages and families. It is still of an appropriate size to maintain a distinct and individual identity, as an enterprising and caring community. The village and neighbourhood supports a number of retail outlets, business premises providing employment, a popular primary school, a pub, two churches and has a large number of sports and leisure clubs.

#### Future

The overwhelming desire of the community, as evidenced through the consultations that have informed this plan, is to preserve this thriving, active village and its keen sense of community spirit. Organic development should be supported but carefully controlled, allowing the village to develop, evolve and not stagnate.

<sup>5</sup>Historic Environment Assessment of Local Service Villages Stratford-on-Avon District County of Warwickshire On behalf of Stratford-on-Avon District Council July 2012 AOC Project No: 32127

## 4 Village Character Appraisal

The following plan, sketches and photographs are an Appraisal of the existing character of Snitterfield and provide the context for the policies particularly those within Housing and Built Environment.

The historical development of the village has bequeathed a unique blend of thoroughfares, green spaces and buildings. Some thoroughfares are dominated by buildings, such as The Green, but most are dominated by green tunnels of trees with glimpses or views of open countryside, such as Church Road, School Road and Whitehorse Hill, many with buildings on one side only. Even the more recent developments in Bell Lane and Hurdlers Lane face open countryside.

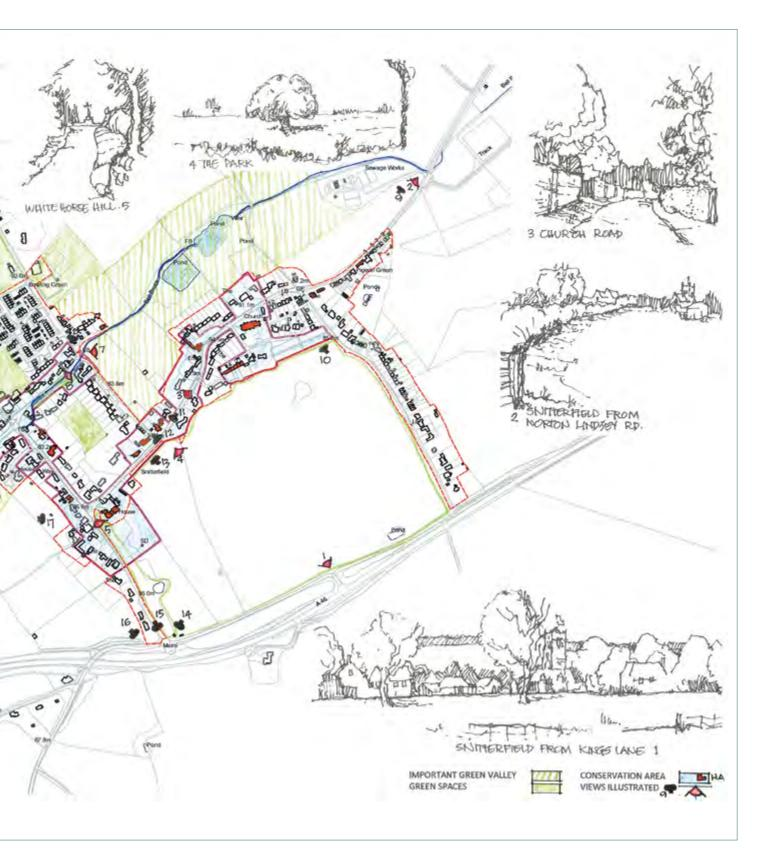
Central to the character of Snitterfield is the green corridor which runs along the Bell and Sherbourne Brook from the ponds in the east along a mature belt of trees along School road and re-appearing again at the western end after being culverted through The Green. It is this interface of lanes, buildings and countryside that gives the village its sense of integration with the Green Belt.

This openness creates attractive views, as one travels, in, out and across the village, where fields penetrate right into the built environment. Many houses also have views over green spaces within the village boundaries.

These views are indicated on the Appraisal Map (right), supported by photographs of noted views.



Figure 2 The Appraisal Map



As well as the green margins to our streets there is an important mix of imposing, tall red brick walls, low stone walls, hedges, traditional dry brick walls and low walls with hedges on top. There are sections of traditional wrought iron estate fencing mixed in with hedging.



View 12 Bell Lane from Church Road



View 13 The Park from Church Road





View 15 White Horse Hill PAGE10 | PRE-SUBMISSION CONSULTATION



View 16 The Green from the War Memorial



View 17 The Green, west to Snitterfield Bushes



View 18 North along the back of The Green



View 19 East from the Green



View 20 Snitterfield Bushes from The Green



View 21 Snitterfield Bushes from Hurdlers Lane



View 22 Bell Lane Junction

A wealth of individual architectural details, such as porches in particular, enhance the village character.

It is to be expected that in a village that dates from before the Doomsday Survey of 1086 there will be a great variety of architecture.

The village is fortunate to have to have many listed buildings<sup>6</sup> scattered through an extensive Conservation Area.

The jewel in the crown and focal point is St James the Great, a fine gothic church started in the 13th century which has evolved over the centuries. (See below)

The surviving 16th and 17th century barns and houses are typically oak framed with red brick infill panels some of which have been painted or rendered.

<sup>6</sup> See Appendix 1 – List of Community Assets and Listed Buildings



St James the Great PAGE 12 | PRE-SUBMISSION CONSULTATION



Horseshoe Cottage



Park House



The Gables

Many would have been thatched, as Fern Cottage and Fernside, but thatch has given way to plain clay tiles in most cases.

Various larger houses have been built over time and are generally to be found along Church Road.

The Conservation Area along The Green has a wealth of Victorian red brick cottages and is a unique jumble of gables, steep tile roofs and walls, either side of a narrow street. It is enhanced with practical and attractive detailing at roof edges and around the windows.

During the 19th century, the Philips and Trevelyan families, successive Lords of the Manor, replaced many thatched cottages with more substantial houses for the estate workers and these are easily recognized by their distinctive brickwork, tall clusters of chimneys, lattice windows with stone surrounds and ornate, carved barge boards to the gables. These are scattered throughout the village.

Much, but not all of the 20th century housing is typical of its era and lacks the detail included in earlier times but it is encouraging to see that in the 21st century more considerate details are being included even with market developments.



Barn at Saddlers



Fern Cottage & Fernside



Holly Lodge



Sycamore House

## 5 Vision Statement

Snitterfield aspires to thrive as a vibrant and distinctive neighbourhood, to continue to respect and reflect the views of its community, to evolve and expand whilst retaining its unique and distinctive character, and to provide an outstanding quality of life for current and future generations of residents.

As residents and with our Parish Council, we will all support this vision by:

- Encouraging a thriving and prosperous community that delivers a high quality of life for all its residents;
- Recognising and protecting the character and history of the neighbourhood area;
- Supporting measured, proportionate, timely and sustainable development to meet local requirements;
- Promoting a flourishing local economy;
- Endorsing policies that have a positive effect on the environment, including those that remove or minimise flood risk, mitigate climate change, reduce our carbon footprint and minimise the impact of increased traffic; and
- Maintaining a high quality natural environment that preserves and enhances biodiversity.

Strategic Objectives						
Housing	To promote new high quality homes in appropriate sustainable locations that meet the needs of the Neighbourhood Area without compromising the distinctive and attractive setting of the village or the natural environment					
Economy	To promote new high quality economic and employment opprotunities in appropriate locations and encourage the retention of existing employers in the Neighbourhood Area					
Built Environment	To promote high quality sustainable design whilst ensuring the historic environment is preserved and enhanced					
Natural Environment	To safeguard our natural environment and enhance biodiversity through sensitive development which protects and enriches the landscape					
Infrastructure	To seek on-going improvements to transport and parking, to flood defences, to utility infrastructure and to digital connectivity especially mobile phone reception and broadband					
Amenities, Leisure and Wellbeing	To ensure that residents have excellent local facilities and access to open spaces and recreation to maintain a strong, active, healthy and vibrant community to help alleviate social isolation.					

## 6 Housing

## Strategic Objective

To promote new high quality homes in appropriate sustainable locations that meet the needs of the Neighbourhood Area without compromising the distinctive and attractive setting of the village or the natural environment.

This is achieved this by identifying two brownfield sites suitable for housing within the village, in line with the policies within the plan.

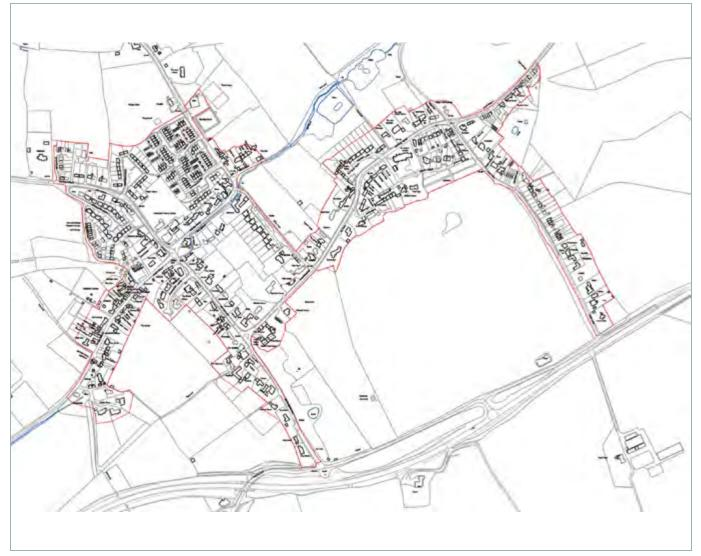


Figure 3 Village Boundary Plan

 $\ensuremath{\mathbb{C}}$  Crown Copyright. All rights reserved. 0100030484

### Policy HI – Village Boundary

The construction of new dwellings will be confined to within the Village Boundary, as defined on the Village Boundary Map (Fig 3), and the sites allocated within Section 12 of this Plan, unless they are in accordance with another policy in this Plan.

#### Explanation

The Neighbourhood Area is heavily constrained by the Green Belt, which washes over the village. Consequently, the District Council Core Strategy does not expect Snitterfield to play a significant role in contributing towards the supply of housing for the district.

Any new development will therefore be restricted to limited infilling within the Village Boundary. This will have the effect of focussing any new development towards the most sustainable location within the Neighbourhood Area.

Small infill development on land within the Village Boundary will provide housing without significant damage to the character and setting of the village and conflict with Green Belt policy. This pattern of gradual and organic development will ensure new dwellings contribute to the attractive appearance and character of Snitterfield and its sense of community.

Under Section 12 of this Plan, 2 sites have been identified for potential opportunity for residential development. Both sites are on the periphery of the village. Both of the sites involve the use of previously developed land<sup>7</sup>.

#### Policy H2 - Prioritising the Use of Brownfield Land

The redevelopment of previously developed (brownfield) land will be supported subject to the following criteria:

- a) The new use would be compatible with the surrounding uses;
- b) Any remedial works to remove contaminants are satisfactorily dealt with;
- c) The proposal would lead to an enhancement in the character and appearance of the site;
- d) The proposal would not conflict with national Green Belt policy; and
- e) The proposal would not conflict with any other policies in this Plan.

#### Explanation

One of the Core Planning Principles in the NPPF<sup>8</sup> is to "encourage the effective use of land by reusing land that has been previously developed land (brownfield land), provided that it is not of high environmental value".

There is a general presumption against the development of greenfield land. Proposals for development on greenfield land must clearly demonstrate exceptional circumstances before proposals will be looked upon favourably.

Brownfield land is defined in Annex 2 of the NPPF and specifically excludes agricultural land and buildings, sports pitches and residential gardens.

## Policy H3 – Use of Garden Land

Development on garden land will only be permitted if it can be demonstrated that proposals will:

- a) Preserve or enhance the character of the area;
- b) Not introduce an inappropriate form of development which is at odds with the existing settlement pattern;
- c) Preserve the amenity of the host dwelling and neighbouring properties;
- d) Provide satisfactory arrangements for access and off road parking; and
- e) The proposal would not conflict with any other policies in this Plan.

#### Explanation

Development within the garden of existing houses can lead to inappropriate development with regard to neighbouring properties and poor means of access. Unless an adequate land area is available or can be assembled and demonstrated to be accessible and sustainable, without causing detrimental harm to the amenity of neighbouring dwellings or to the character of the area, then development will be resisted.

Detrimental harm to the amenity of a neighbouring property includes loss of daylight and sunlight (overshadowing), intrusive or overbearing development and loss of privacy (overlooking).

### Policy H4 – Affordable Housing

This Plan supports the provision of small scale affordable housing on rural exception sites adjacent to the Village Boundary in accordance with the needs of the local community as identified through a Housing Needs Survey.

Appropriate affordable housing tenures will be secured in perpetuity through a Section 106 legal agreement. The criteria for local occupancy are currently set out in the Housing Needs Survey 2014.

#### Explanation

Due to its status as a Green Belt village, new residential development within the Neighbourhood Area will be limited to infilling. It is therefore unlikely that such developments will be of a scale which attracts a proportion of affordable housing.

Rural exception sites are small sites used solely for affordable housing on land adjoining existing villages such as Snitterfield which would not otherwise be released for general market housing because it is subject to policies of restraint such as Green Belt. Such sites seek to address the needs of the local community by accommodating households who are either current residents or have an existing family or employment connection. Rural exception sites are supported under paragraph 54 of the NPPF.

In order to ensure that this Plan facilitates growth in the affordable housing sector, Policy H4 supports the development of affordable homes under 'rural exceptions' for occupation by people originating from or with a

clear connection to the Parish of Snitterfield in accordance with the needs identified in the Snitterfield Housing Needs Survey 2014<sup>9</sup>. This Plan supports the need for affordable housing and promotes homes in sustainable locations, unless special circumstances exist e.g. rural workers accommodation.

This Plan supports the need to update Housing Needs Surveys on a regular basis in order to ensure that the needs of the community are properly captured.

#### Policy H5 – Market Housing Mix

Developments of 5 or more units should seek to meet the requirements identified by current up-todate evidence such as the Strategic Housing Market Assessment or the Residential Parish Survey conducted to inform this Plan.

Specialist accommodation for the elderly and infirm will be supported, subject to compliance with other policies in this plan.

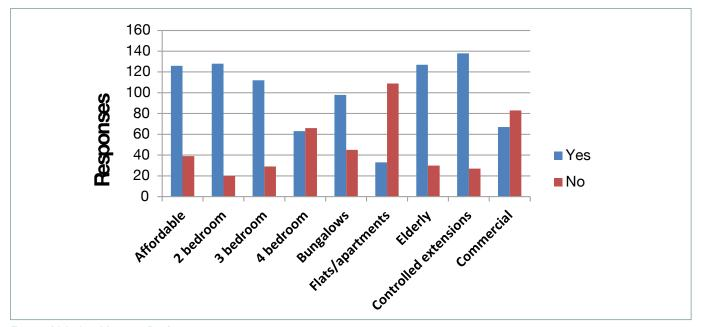
#### H5 Explanation

A residential Parish Survey<sup>10</sup> in 2013 identified the market housing preferences in the Parish (below).

This Plan also supports the provision of accommodation and/or facilities to encourage the elderly (or otherwise infirm or disabled) population to remain within our parish community for the whole of their lives where that is their wish, in particular avoiding late-stage relocation distress due to deteriorating mobility and health, simultaneously facilitating downsizing and release of larger properties.

The provision of housing for young people and families is also an important component in achieving a balanced and mixed community.

<sup>9</sup> See Policy SSA2, <sup>10</sup> Snitterfield Neighbourhood Plan Questionnaire 2013





PAGE 18 | PRE-SUBMISSION CONSULTATION

## 7 Economy

### Strategic Objective

## To promote new high quality economic and employment opportunities in appropriate locations and encourage the retention of existing employers in the Neighbourhood Area.

One of the three roles in achieving sustainable development is the economic role<sup>11</sup>. Pivotal to achieving this role and contributing to building a strong, responsive and competitive economy is the need to ensure that sufficient land of the right type is available in the right places and at the right time. Additionally, the provision of infrastructure and the identification and coordination of development requirements are vital.

This Neighbourhood Development Plan seeks to provide the local policy framework to deliver this role by encouraging opportunities for the development of local employment and preserving the local employment opportunities that currently exist.

<sup>11</sup> Paragraph 7 of the NPPF

## Policy ECONI – Protecting and Supporting Existing Employment Sites

Proposals for the change of use or redevelopment of land or premises identified for, or currently in, employment use will not be permitted unless:

- a) There is a sufficient supply of sites for a range of employment uses to meet both immediate and longer term requirements over the Plan period; and
- b) The applicant can demonstrate that the site/premises is no longer capable of meeting employment needs; or
- c) Development of the site for other appropriate uses will facilitate the relocation of an existing business to a more suitable site; or
- d) Unacceptable environmental problems are associated with the current use of the site and the proposal will remove them.

Limited extensions to existing commercial buildings in the Neighbourhood Area will be supported providing there is no conflict with other policies in this Plan.

#### Explanation

The Neighbourhood Area is fortunate to have a number of important employment sites within it, covering industrial, leisure, retail and commercial activities.

The protection of these sites for the purposes of local jobs and local custom assists in achieving sustainable living. It is important that the infrastructure necessary to sustain these business ventures is maintained and enhanced (see section 11).

A survey of 40 local businesses was carried out in May 2014<sup>12</sup>, with a response rate of 52%.

The major issues identified were planning constraints (linked to the Green Belt), a lack of high-speed broadband (now resolved for most locations in the village), and poor public transport.

The survey identified reasons for their location (in order):

- Access to the main road network
- Quality of the environment
- Proximity to customers
- Nature of the local economy
- Availability of broadband

### Policy ECON2 – Promoting New Employment Opportunities

Proposals for new employment sites consistent with other policies in this Plan and which support the growth of local employment will be encouraged.

The development of new local employment opportunities will be encouraged within the Neighbourhood Area providing that they:

- a) Do not have a detrimental impact on residential amenity;
- b) Do not lead to the loss of green infrastructure;
- c) Do not have an unacceptable impact on traffic; and
- d) Do not conflict with national policy.

#### Explanation

This Plan seeks to improve local employment provision, supporting more local job opportunities in the community. The 2011 Census shows that Snitterfield is very much a commuter location<sup>13</sup> with much of the working population commuting out. Diversification of the local economy would be encouraged to help address this issue.

This Plan sets out to maintain and encourage the growth of the local economy, sustaining the community, and enhancing local facilities whilst protecting its character and Green Belt status.

<sup>&</sup>lt;sup>12</sup> Snitterfield Business Survey 2014

<sup>&</sup>lt;sup>13</sup> Travel to Work Table, page 4, Snitterfield Census Profile 2011

## 8 Built Environment

### Strategic Objective

## To promote high quality sustainable design whilst ensuring the historic environment is preserved and enhanced.

Paragraph 58 of the National Planning Policy Framework states that Neighbourhood Development Plans "...should develop robust and comprehensive policies that set out the quality of development that will be expected for the area".

This Plan seeks to achieve this objective through the implementation of the following policies.

## Policy BEI – Responding to Local Character

All development proposals must demonstrate how local character has been taken into account during the conception and evolution of a design in accordance with the following principles:

- a) Be compatible with the distinctive character of the area, respecting the local settlement pattern, building styles and materials;
- b) Be of a density that is in keeping with the character of the surrounding development and landscape;
- c) Preserve and enhance heritage assets including listed buildings and the designated Conservation Areas;
- d) Protect, and enhance landscape and biodiversity by incorporating landscaping;
- e) Be consistent with Warwickshire Landscape Guidelines;
- f) Conserve views to and from higher slopes, skylines and sweeping views across the landscape;
- g) Have regard to the impact on tranquillity, including dark skies;
- h) Not increase the likelihood of surface water flooding within the village or exacerbate foul drainage capacity problems; and
- i) Be preceded by an appropriate archaeological survey to ascertain the implications of development on below ground heritage assets.

Proposals that do not positively contribute to local character will be resisted.

#### Explanation

It is important to incorporate Local Character into new developments by reflecting the density, massing, shapes, materials and architectural detailing of the local building stock and in particular the relationship with their surroundings.

### Policy BE2 – Effective and Efficient Use of Land

All development proposals must demonstrate an effective and efficient use of land. The effective use of land can assist in delivering sustainable development in the following ways:

- a) Density which is designed to enhance the character and quality of the local area, commensurate with a viable scheme and infrastructure capacity;
- b) Giving priority to reusing previously developed land over greenfield land; and
- c) Bringing empty properties back into use.

#### Explanation

Paragraph 47 of the National Planning Policy Framework encourages a local approach to housing density to reflect local circumstances.

While there is no rigid design density set for the Neighbourhood Area, in all cases development will be expected to respond to local character. Higher densities close to the village centre where there is a higher level of accessibility may be acceptable whereas lower densities will be more appropriate on the periphery of the village. Densities would not normally be above 25-30 dwellings per hectare.

The height, scale and massing of new buildings should have regard to the context of the individual site and the surrounding area. Building heights should be lower towards the edge of the village to assist in the assimilation of new development into the surrounding countryside/landscape.





Example of traditional brickwork PAGE 22 | PRE-SUBMISSION CONSULTATION

Example of traditional window

## Policy BE3 – Neighbourhood Design Guidelines

The following important design principles should be addressed by all development proposals across the Neighbourhood Area:

- a) Extensions to buildings shall not exceed 30% of the volume of the building as it existed at the time when the Green Belt was established in 1975, or when built (if later). Where the host property is a replacement dwelling which has already benefitted from an increase in volume of 30% or more, further extensions will not normally be permitted;
- b) Provision of space between buildings or groups of buildings to preserve views;
- c) Arrangement of buildings to follow established building lines and road hierarchy;
- d) Reflect traditional building form and shape with roof pitches of generally 40° or more with varied ridge and eaves lines and heights;
- e) Use of local materials such as brick, white render, plain tiles and slate;
- f) Incorporate traditional brick detailing to eaves, verges and window and door surrounds;
- g) Where windows consist of a mix of opening and fixed lights the fixed lights should have a dummy opening casement so that the appearance of the window is uniform and not a "winking eye";
- h) Provision of working chimneys of traditional brick construction;
- i) Use of traditional metal or timber windows and doors recessed into the brickwork, with a preference to blue brick or plain tile cills; and
- j) Sensitive siting of PV and solar panels where they are not seen from the road. Particular importance should be given to the proximity to listed buildings or the effect on views in and out of the conservation area.

The above policies should not necessarily discourage the very highest quality modern design.

#### Explanation

The overall design, layout and architectural features of any new buildings erected within the village should be consistent with the adjacent properties. Similarly any alteration to existing properties, particularly those within a designated conservation area, should employ building materials and design characteristics which are in harmony with the original and adjacent properties.

The provision and use of off-street parking spaces should be an essential element of planning consents for new building and any alteration or extension which removes or reduces off-street parking spaces should not be granted.

The existing character of the village of Snitterfield is largely determined by the open spaces within the square pattern of the development and the surrounding Green Belt agricultural land. These features should be at the forefront of any development proposal to ensure that the concept of space within the village is retained.

### Policy BE4 – Designing Out Crime

The recommendations of the Warwickshire Constabulary and the extent to which the Secured by Design Scheme has been taken into account will be given significant weight in the consideration of all development proposals.

All development proposals will be expected to demonstrate how the design has been influenced by the need to plan positively to reduce crime and the fear of crime and how this will be achieved.

Proposals which fail to satisfactorily create a safe and secure environment will not be supported.

#### Explanation

The Government places great importance on creating safe and accessible environments where crime and disorder, and the fear of crime, do not undermine quality of life or community cohesion (paragraph 58 of the National Planning Policy Framework). There are many recommendations on how to design out crime.

### Policy BE5 – Lighting

General lighting should be kept to a minimum compatible with highway safety. Amenity lighting of buildings should be kept to a minimum and use controlled by sensors.

Lighting schemes helping to reduce light pollution and contribute to dark skies will generally be supported.

#### Explanation

In the Parish Survey residents liked "dark skies" as a feature of the village and this is a result of limited lighting on all roads and the use, for example on The Green, of lower height street lighting with amber coloured lights.

### Policy BE6 – Parking

All new development must include adequate provision for off-road parking. Dwellings comprising two or more bedrooms must provide off-road spaces for at least two cars per dwelling (excluding garages but including car ports). Additionally, dwellings must provide secure storage space for cycles.

Non-residential developments must provide adequate parking in accordance with the County Councils adopted standards.

New developments must develop easy pedestrian and cycle routes into the village centre and to schools.

#### Explanation

There are a number of areas of the village with inadequate off-road parking. On-road parking presents significant problems for vehicular traffic in the village. This has been exacerbated by the poor public transport links and the continued trend of multiple car ownership per household. Additional development which creates extra bed spaces or commercial floor space will be expected to demonstrate adequate off-road parking provision.

## Policy BE7 – Preservation of Heritage Assets

Proposals which cause harm to the special historical or architectural fabric and interest of listed buildings and Scheduled Ancient Monuments and their settings will not be supported.

Proposals, including changes of use, which enable the appropriate and sensitive restoration of listed buildings, will be supported.

All proposals must, as a minimum, preserve the important physical fabric and settings of listed buildings and Scheduled Ancient Monuments.

Development within and adjacent to all heritage assets will be strictly controlled. Development which fails to preserve or enhance the character or appearance of the Conservation Area will not be supported.

#### Explanation

The preservation of valuable heritage assets is of paramount importance to parishioners.

The Conservation Area is specifically defined and protected because of its special architectural and historic interest. Great weight should be placed on the need to preserve or enhance this Area.

These are vital factors in giving the village its history and character and all new buildings should ensure that they respect and do not damage the appreciation of these assets. New buildings should be sympathetic in size, appearance and siting. Special advice is available from the Conservation Department of Stratford District Council.

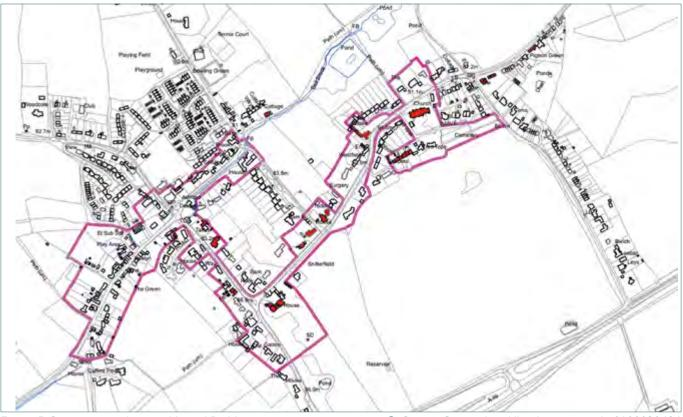


Figure 5 Conservation Area and Listed Buildings

© Crown Copyright. All rights reserved. 0100030484

### Policy BE8 – Agricultural Land

Development proposals which would result in the complete or partial loss of the best and most versatile agricultural land will not be permitted unless there are exceptional circumstances that outweigh the loss.

#### Explanation

The village is surrounded by agricultural land and forms part of the village character and should only be used for development in exceptional circumstances. In the Landscape Sensitivity Study 2012 undertaken by White Consultants in association with Steven Warnock, the Snitterfield maps show high-medium sensitivity to housing to most land surrounding of the village and high sensitivity to commercial development. The West Midlands Green Belt washes over virtually the whole of the Neighbourhood Area.

The irreversible development of open agricultural land should not be permitted where it would result in the loss of the best and most versatile agricultural land except where it is development necessary for the purposes of agriculture.

#### Policy BE9 – Replacement Dwellings

Proposals for replacement dwellings must respect the character and appearance of the locality. Particular importance is placed on sensitive sites such as those within conservation areas or affecting the setting of listed buildings.

All proposals for replacement dwellings must:

- a) Be no more than 30% larger, in volume, than the existing dwelling;
- b) Include suitable facilities for garaging, garden maintenance and domestic storage;
- c) Be on a similar footprint as the existing dwelling unless for site planning reasons an alternative footprint is necessary;
- d) Be of an appropriate scale so as not to be too dominant or adversely affect the amenity of neighbouring uses;
- e) Demonstrate how a replacement is more sustainable in the longer term than refurbishment, alteration or extension to the existing building; and
- f) Demonstrate that protected species will not be harmed as a result of the proposals.

This policy will only apply to lawful dwellings and does not apply to caravans or mobile homes.

#### Explanation

This policy is designed to facilitate the renewal of the existing housing stock with appropriate replacements. It is not intended to overly restrict people's freedom and expression of interest in design and layout.

However, it is important to recognise the role of sustainability by ensuring that good quality habitable dwellings are not simply demolished to meet a personal preference or desire. In this respect, all new replacement dwellings will be expected to enhance design and create a more sustainable living environment in the longer term.

## Policy BEI0 – Conversion and Reuse of Buildings

The conversion of redundant buildings built of traditional materials and of architectural merit to housing, permanent business space or residential tourist accommodation will be accepted provided the development:

- a) Does not have an unacceptable impact on the visual and landscape amenity of the area;
- b) Does not have an unacceptable impact on neighbours' amenity;
- c) Does not cause harm to nature conservation interests;
- d) Benefits from a safe and convenient access to the site or a satisfactory access can be created;
- e) The building is genuinely capable of being converted without significant modification, rebuilding (including foundations and walls) or extension; and
- f) Ancillary and/or outbuildings and boundary treatments are in keeping with the character and setting of the original building.

Such applications will be expected to demonstrate compliance with the above criteria through the submission of supporting documentation such as ecological surveys and structural engineer's surveys.

#### Explanation

If sensitively converted, the reuse of redundant buildings can have a positive impact on the amenity of the area and create a sustainable form of development without any additional harm to the landscape. The reuse of redundant agricultural buildings can also be of benefit to the sustainability of farms and other rural businesses particularly when creating ongoing revenue through holiday lettings.

### Policy BEII – Empty Homes and Spaces

Proposals which bring back into active use empty homes will be supported and encouraged. This includes any ancillary works required to facilitate the reuse of the building.

Proposals which seek to utilise empty or unused spaces within existing buildings will be looked upon favourably providing there are no adverse environmental impacts and the new use is compatible with the existing neighbouring uses.

#### Explanation

Properties that are empty could play a more important role in meeting housing demand in the Neighbourhood Area. While there is clearly a need to build new homes, ignoring the potential of empty homes is a costly environmental mistake.

Creating homes from empty properties saves substantial amounts of materials over building new houses. It also minimises the amount of land used for development. Refurbishing and repairing empty homes can also help improve streets and neighbourhoods, as empty properties are often unsightly attracting problems, such as fly tipping, vandalism and arson.

## 9 Natural Environment

#### Strategic Objective

## To safeguard our natural environment and enhance biodiversity through sensitive development which protects and enriches the landscape.

Preserving and enhancing local biodiversity is of paramount importance.

Considering the mainly man-made landscape, Snitterfield Parish (the Neighbourhood area) is surprisingly biodiverse. As an example, in the last ten years as many as 114 bird species have been recorded<sup>14</sup> in the parish, with 67 species breeding. Several Notable Birds<sup>15</sup>, bird species of conservation concern, are thriving. There are a large number of mammal and insect species recorded. As in the rest of the country, reptiles are not common.

The landscape in the Neighbourhood Area is dominated by farmland with the village occupying a central location. The richest biodiversity is found along brooks and ponds, in the very few meadows (unimproved grassland) and the fragmented woodlands. The village gardens are generally wildlife friendly and have larger biodiversity than the surrounding farmland, but the overall biodiversity in the village is created by the interface between gardens and farmland.

The SSSIs (Sites of Special Scientific Interest) and a Local Nature Reserve already have protected status. In addition, there are many identified Ecosites<sup>16</sup> that need to be protected from development. The very few ancient trees<sup>17</sup> and the mature trees and hedges also need to be protected from development. At present, the Green Belt status is providing some protection for the parish (including the village), but it is important that the natural assets are preserved and the biodiversity enhanced when pressure for new housing increases in the future.

As well as the protected sites, the parish has many public footpaths and bridleways that can be enjoyed by all generations year round for free. Many residents are active members of conservation organisations like Warwickshire Wildlife Trust (WWT) and the RSPB, and volunteer for surveys and reserve maintenance.

Research shows that living near natural areas substantially reduces the risk of many major diseases, improves mental health, reduces crime and promotes social cohesion<sup>18</sup>.

- <sup>14</sup> BTO Bird Atlas complemented by local records by birdwatchers. See also Appendix 5
- <sup>15</sup> Warwickshire Biological Records Centre (WBRC) BAPs, NERC Act S.41, Wildlife & Countryside Act, Red and Amber listed bird species Dec. 2015
- <sup>16</sup> WBRC, http://maps.warwickshire.gov.uk/greeninfrastructure/
- <sup>17</sup> http://www.bristol.gov.uk/sites/default/files/documents/environment/land\_management/tree\_management/tree-forum-ancient-and-Veteran-Tree-HAP.pd
- <sup>18</sup> Natural World magazine, Spring 2015, Tony Jupiter



Snitterfield Ponds. Photo: Stephen Clarkson

# Policy NEI – Protection of Sites of Special Scientific Interest and Local Nature Reserve

Development which would adversely affect either directly or indirectly the Sites of Special Scientific Interest or the Local Nature Reserve, will not be supported.

#### Explanation

Presently there are five areas in the Parish that already enjoy a higher protection status. There are 4 areas designated Sites of Special Scientific Interest (SSSI) under Section 28 of the Wildlife and Countryside Act 1981 (as amended). There is also one Local Nature Reserve (LNR). The SSSIs and the LNR are shown on Figure 6 and they are:

- Snitterfield and Bearley Bushes SSSI n.b. Bearley Bushes is right along the Parish border.
- Sherbourne Meadows SSSI straddles the Parish border.
- High Close Farm SSSI is a Geological Conservation Review Site.
- The Welcombe Hills and Clopton Park Nature Reserve is a LNR.

The Warwickshire Wildlife Trust (WWT) is responsible for the care of Snitterfield and Bearley Bushes SSSI and High Close Farm SSSI. WWT also manages The Welcombe Hills and Clopton Park Nature Reserve for its owners, The Stratford Town Trust.

Further information on SSSIs is in Appendix 2, and on Ecosites in Appendix 3.

The SSSIs, LNR and most Ecosites can be reached by public footpaths.

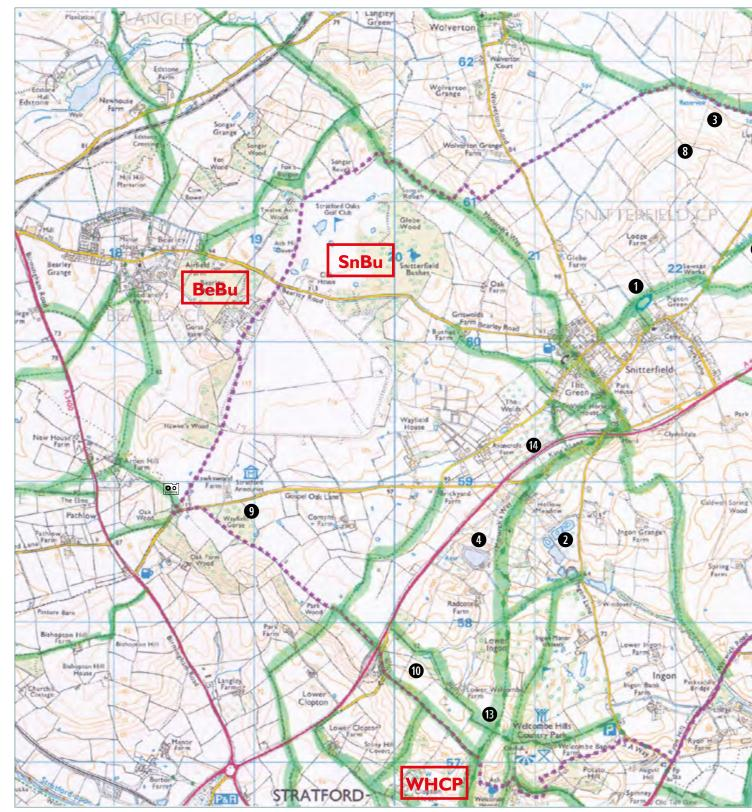
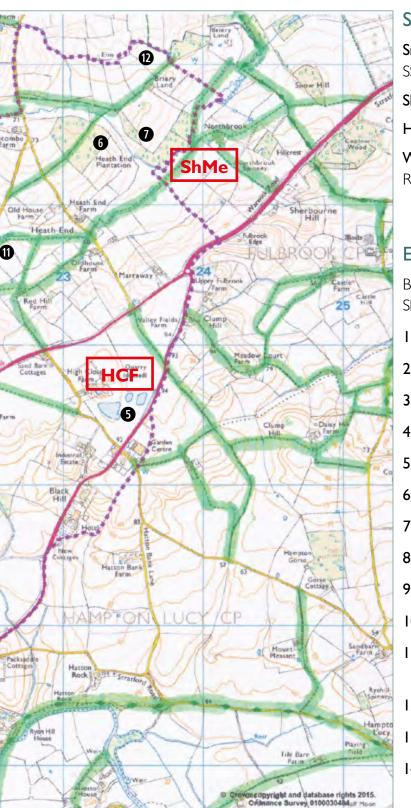


Figure 6 SSSIs, LNR and Ecosites, as well as public footpaths (high-lighted in green) PAGE 30 | PRE-SUBMISSION CONSULTATION The Monarch's Way (marked on the map) comes in to the village from the south and joins Kings Lane, continues along White Horse Hill, Smiths Lane and Bearley Road, and leaves the village across from the pub going north.



## SSSIs and LNR

**SnBu & BeBu** Snitterfield Bushes and Bearley Bushes SSSI

ShMe Sherbourne Meadows SSSI

HCF High Close Farm SSSI

**WHCP** The Welcombe Hills and Clopton Park Nature Reserve

### **Ecosites**

Brooks – not numbered – Bell Brook, Bearley Brook, Sherbourne Brook, etc.

- The two ponds in the village
- 2 The fishing ponds along Ingon Lane
- 3 Luscombe Farm reservoir and pond
- 4 The large pond near Radcote Farm and A46
- 5 Ponds belonging to High Close Farm
- 6 Heath End Plantation
- 7 Wood east of Heath End Plantation
- 8 Wood west of Luscombe Farm
- 9 Wayfield Gorse
- 10 Two woods along path from A46 to the obelisk
- II Public footpath along Bell Brook from Snitterfield Lane to Heath End
- 12 Heath End, Briery Land
- 13 The area around the obelisk on Welcombe Hill
- 14 The Orchards

Snitterfield Bushes and the nearby Bearley Bushes were once part of a larger area of semi-natural broadleaved woodland that has been split by a war-time airfield. The site has been selected as an example of two types of woodland now scarce in Warwickshire. The rich ground flora contains several species uncommon in the county. The site is also important for its butterflies.

Sherbourne Meadows is an SSSI area that straddles the Parish border. It is the largest example of unimproved neutral grassland in Warwickshire (19 ha). These grasslands have not been subject to fertilizers, slurry or herbicides, and are characteristically botanically species-rich and support many birds and insects.

High Close Farm SSSI is a Geological Conservation Review Site that provides evidence for Glacial Lake Harrison, which is thought to have covered a large part of the Midlands during the Wolstonian Glacial Period. The gravel at this site contains more Jurassic material than is typical, suggesting the involvement of a tributary to the main Baginton Gravel river.

The Welcombe Hills and Clopton Park Nature Reserve is a Local Nature Reserve with grassland and woodland. Woolly Thistle, Quaking-grass and Adder's-tongue hide Yellow Meadow Ant hills which illustrate the wonderful lack of disturbance. The woodland is full of oak, Horse-chestnut and Beech with English Elm. Birds are plentiful, with Great Spotted Woodpecker, Sparrowhawk, Little Owl, Treecreeper and finches enjoying the woodland where Ravens breed. In April 2016, Warwickshire Wildlife Trust installed a Shakespeare Audio Trial in the reserve.

The SSSIs are described in more detail in Appendix 2.

### Policy NE2 – Protection of Natural Features and Other Areas of Rich Biodiversity

Development should protect, and where possible enhance, the natural environment including important landscapes, Ecosites, natural features, wildlife corridors and other biodiversity-rich areas. Development will not be permitted that will destroy or adversely affect these features.

The "mitigation hierarchy" policy must be followed for ensuring activities do not have unnecessary impacts on the environment.

All new developments should incorporate the planting of appropriate native tree and hedge species, as well as nectar-rich plants in their plans. New planting should connect habitats to maintain and improve wildlife corridors.

When constructing boundaries, hedges should be used in preference to walls and close boarded fences.

Opportunities to create, enhance and restore adjacent habitats for biodiversity will be encouraged.

#### Explanation

It is important to ensure protection of the rural character of the Neighbourhood Area. This is achieved through maintenance and enhancement of important landscape features such as ponds, brooks, meadows, woods, trees and hedgerows.

Many Ecosites have been identified by Warwickshire Biological Records Centre (WBRC)<sup>19</sup> (part of Warwickshire County Council) and local amateur naturalists. These are shown in Figure 6 and further described in Appendix 3. The most valuable natural features and Ecosites are the brooks and larger ponds, followed by unimproved grassland (meadows), small woods and copses, and trees and hedgerows.

The important wildlife habitats are fragmented in the Neighbourhood Area, which make the wildlife corridors<sup>20</sup> very important. These are brooks or hedgerows that connect wildlife populations that have been separated by human activities or structures (such as roads or development). Wildlife corridors may also help facilitate the re-establishment of wildlife populations.

Detailed maps of existing wildlife corridors and habitat connectivity in Warwickshire, including the Neighbourhood Area, can be found on the WBRC website<sup>21</sup>.

The mitigation hierarchy<sup>22</sup> is a policy for ensuring activities do not have unnecessary impacts on the environment:

- In the first instance harm should be avoided, for instance by locating development at a different site
- Where this is not possible the impacts should be mitigated, for instance through the detailed design of the development
- Lastly any residual impacts should be compensated for, for instance, by restoring or recreating habitat elsewhere

Development will be expected to ensure that the natural features and functions of watercourses and their wider corridors are retained, and where relevant reinstated, and that appropriate habitat buffers are established. In all cases development is expected to not adversely affect:

- a) the integrity of the watercourse structure;
- b) the quality of the water and result in pollution due to unauthorised discharges and run off; or
- c) the ecological quality and character of the waterways.

Ornamental garden ponds are not considered "natural ponds". Existing ponds should be retained and improved from a wildlife perspective. New ponds or smaller water features should be promoted. Boggy areas should be restored as ponds.

All development will be expected to protect mature trees and hedges.

Native trees and hedges recommended by Royal Horticultural Society (RHS)<sup>23</sup> to be used in gardens can be found in Appendix 4. Leylandii and laurels should be avoided, as non-native species.

- <sup>19</sup> WBRC, http://maps.warwickshire.gov.uk/greeninfrastructure/
- <sup>20</sup> Definition from http://study.com/academy/lesson/wildlife-corridors-definition-lesson-quiz.html : A wildlife corridor is a way of connecting these fragmented habitats. The corridor allows movement between isolated patches of habitat without other disturbances such as traffic or development.
- <sup>21</sup> WBRC, http://maps.warwickshire.gov.uk/greeninfrastructure/
- <sup>22</sup> http://www.icmm.com/document/9460
- <sup>23</sup> The Royal Horticultural Society www.rhs.org.uk

#### Policy NE3 – Biodiversity and Protection of Individual Species

Development will not be permitted unless it protects, enhances and/or restores habitat biodiversity. Development proposals will be expected to demonstrate that they:

- a) will not lead to a net loss of biodiversity by means of an approved ecological assessment (see NE6) of existing site features and development impacts;
- b) protect or enhance biodiversity assets and secure their long term management and maintenance; and
- c) avoid negative impacts on existing biodiversity.

The "mitigation hierarchy" policy must be followed for ensuring activities do not have unnecessary impacts on the environment.

Development will not be permitted in areas where Notable Bird Species or other rare or vulnerable wildlife or plant species would be affected.

#### Explanation

All development should take steps to enhance biodiversity both within and outside of designated areas. Development should, wherever possible and feasible, retain, enhance and manage and if appropriate reintroduce the District's indigenous biodiversity.

There are many Notable Bird Species and other rare or vulnerable wildlife and plant species recorded in the Parish. On the Notable Bird Species list<sup>24</sup> there are 180 species whereof 56 have been recorded in the Parish. WBRC and local amateur naturalists have also recorded many other rare and vulnerable species, for example Adder, Common Lizard, bats and Great Crested Newt.

The Snitterfield Oak along Church Road has a girth of more than 8 metres, making it about 700 years old<sup>26</sup>. This is the only ancient tree<sup>25</sup> recorded in the Parish, but there are other old trees that possibly could be added to the records.

- <sup>24</sup> Oct. 2015, updated Dec. 2015, WBRC, part of Warwickshire County Council
- $^{\rm 25}$  The Veteran Trees of Warwickshire, Steven Falk, 2011
- <sup>26</sup> http://www.bristol.gov.uk/sites/default/files/documents/environment/land\_management/tree\_management/tree-forum-ancient-and-Veteran-Tree-HAP.pdf



Barn Owl hunting in LGS 2. Photo: Paul Cross PAGE 34 | PRE-SUBMISSION CONSULTATION



Elephant Hawk moth. Photo: Claes Martenson

# Policy NE4 – Designated Local Green Spaces

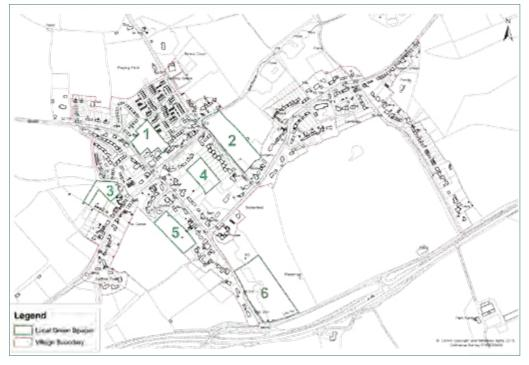
Designated Local Green Spaces within or surrounding the village will be protected and where possible enhanced in order to ensure a suitable quantum and quality of amenity space is available for the local community. Local Green Space designations will be used to ensure that locally important and valued green spaces, whether private or public, are protected from development, except in very special circumstances.

#### Explanation

Paragraph 76 of the NPPF enables local communities to designate land as Local Green Space in order to safeguard these important spaces from new development other than in very special circumstances<sup>27</sup>. In accordance with paragraph 77 of the NPPF, Local Green Spaces have been designated based on their close proximity, special qualities and local historic and environmental importance to the local community.

All designated Local Green Spaces are capable of enduring beyond the end of the plan period and do not represent extensive tracts of land. In addition to the Green Belt status of the land, Local Green Space designation is also justified due to the special qualities and important contribution they play within the physical and natural environment of the village and the social role they provide for local residents. Figure 7 shows the location and extent of Local Green Space designations.

<sup>27</sup> http://planningguidance.planningportal.gov.uk/blog/policy/achievingsustainable-development/delivering-sustainabledevelopment/8promoting-healthy-communities/#paragraph\_76



Local Green Spaces

- School Playing Field
- 2 Land East of Bell Lane
- 3 Small Playing Field, Allotments and Field
- 4 Land to the rear of Appleton House
- 5 Land to the South of Frogmore Road
- 6 Land East of White Horse Hill

Figure 7 Local Green Spaces

© Crown Copyright. All rights reserved. 0100030484

# Policy NE5 – Landscapes, Vistas and Skylines

Development proposals must demonstrate how they are appropriate to, and integrate with, the character of the landscape setting whilst conserving, and where appropriate, enhancing the character of the landscape including important local features. Development proposals should ensure that all prominent views of the landscape and important vistas and skylines are maintained and safeguarded, particularly where they relate to heritage assets, village approaches and settlement boundaries.

#### Explanation

The landscape of the parish contributes immensely to the quality of its environment and is integral to the quality of life of residents. It is important that it is protected and enhanced and that development proposals do not undermine its quality.

The character of the landscape is derived from 'natural' factors – its geology, geographic location and the characteristic vegetation and habitat types it sustains, coupled with human intervention and cultural influences over time. These factors generate a number of elements and need to be considered if development is to be sensitively accommodated without adverse effect on the character of the landscape or if development is to contribute to an enhancement of landscape character by improving degraded elements. They include landscape elements that contribute to local distinctiveness – habitat types, building materials and design; historic and cultural elements, for example, settlement, field or transportation patterns, walls, landmarks, open spaces, parks, gardens and orchards; levels of activity, tranquillity and day/night-time appearance; the condition of landscape elements; and views into and out of the landscape.

## Policy NE6 – Ecological Surveys

Where evidence suggests that development may have an impact on a site of national, regional or local importance or a priority habitat or species (see NE1, NE2 and NE3), applicants will be expected to provide:

- a detailed ecological survey undertaken at an appropriate time, which assesses cumulative impacts;
- other surveys as appropriate; and
- a mitigation plan.

Development will not be permitted unless it can be demonstrated that any mitigation or compensatory measures proposed have been subject to an Ecological Assessment. The Ecological Assessment should include due consideration of the importance of the natural asset, the nature of the measures proposed (including plans for long term management) and the extent to which they reduce the impact of the development.

Development must follow any applicable Biodiversity Action Plan (BAP).

#### Explanation

All development proposals must have regard to their potential impact on biodiversity. Where necessary, applications will be supported with the necessary survey information to establish which species are affected and ways in which any adverse impact can be avoided or mitigated.

There are at least 55 local Biodiversity Action Plans (BAPs) existing at Warwickshire County level<sup>28</sup> (June 2015). Many of these could be applicable to a development plan in the Parish/Neighbourhood Development Area.

This Plan supports the creation of a local BAP for the Neighbourhood Area particularly in the event that a significant increase in pressure for development emerges. All proposals should take account of the local BAP and show what effect, if any, they will have on local biodiversity. Where development involves a loss of biodiversity or habitat, appropriate habitat should be created in mitigation.

# Policy NE7 – Renewable Energy

Development proposals relating to the production of renewable energy will be supported especially when this leads to a tangible benefit to the community. Plans coming forward should ensure that adverse impacts are addressed, including cumulative landscape and visual impacts and are not in conflict with any other policies in this Plan.

#### Explanation

We are all charged by our future generations to create a sustainable future and recognise the imperative of mitigating the worst effects of climate change.

National and international objectives:

- UK Climate Change Act 2008 80% reduction in greenhouse gas emissions by 2050
- International agreement To hold the increase in global average temperature below 2°C above pre-industrial levels

To support these objectives we will promote the use of renewable technologies within the parish with a desire to become a carbon neutral parish for electricity, providing our community with environmental, economic and social resilience. Snitterfield will continue to be a leading example of the decarbonisation of village communities.

We recognise that the opportunity to generate power through wind<sup>29</sup> or hydro within the parish is limited, making solar the most likely means of energy generation.

<sup>&</sup>lt;sup>28</sup> Warwickshire County Council, June 2015

<sup>&</sup>lt;sup>29</sup> Small Wind Energy Feasibility Study http://www.snitterfieldacc.org/page.php?pageid=windstudy

# 10 Infrastructure

## Strategic Objective

To seek on-going improvements to transport and parking, to flood defences, to utility infrastructure and to digital connectivity especially mobile phone reception and broadband.

## Policy INI – Infrastructure Criteria

All new developments within the Neighbourhood Area, must not adversely impact the existing infrastructure.

All new developments must be sustainable.

Developments must demonstrate:

- a) A satisfactory Sustainable Drainage System has been adopted which demonstrates that the development will not increase the likelihood of surface water flooding;
- b) Connection to fibre-optic network will be provided;
- c) A high standard of energy efficiency measures is incorporated in the design of the proposed dwellings; and
- d) All proposed path and driveway areas incorporate permeable surface materials.

Development must follow any applicable Biodiversity Action Plan (BAP).

#### Explanation

Development must not exacerbate existing problems with the foul and storm water drainage system in Snitterfield. This policy aims to ensure that development does not make the current situation worse by requiring appropriate mitigation measures are in place in a timely manner.

Flood risk management is the responsibility of the Environment Agency and the Lead Local Flood Authority (Warwickshire County Council) for Bell Brook. Responsibility for Bearley Brook lies with Stratford on Avon District Council. In the future, developers will be required to meet the national and local guidelines for Sustainable Drainage Systems (SuDS) as set out by SuDS Approval Bodies (SABs). Consideration should be given to all mitigation measures including the retention of land which can be used to slow down the flow of surface water and the creation of containment ponds.

# Policy IN2 – Drainage and Flooding

All proposed development should be located in Flood Zone 1 (low probability flood risk) and not in Flood Zones 2 or 3<sup>30</sup>.

Appropriate Sustainable Drainage Systems (SuDS) must be incorporated into all new developments following the SuDS hierarchy. This should maximise any opportunities to enhance biodiversity, create amenity and contribute towards green infrastructure. Infiltrations SuDS and above ground SuDS attenuation, such as swales, ponds and other water-based ecological systems, should be used wherever feasible as there is a presumption against the underground storage of water.

Where it can be demonstrated that it is not practicable, development proposals should maximise opportunities to use SuDS measures which require no additional land take, such as green roofs, permeable surfaces and water butts. All development proposals should seek to control and discharge runoff generated on site to the Greenfield runoff rate for all return periods up to the 1 in 100 year plus climate change critical storm event using above ground sustainable drainage systems.

The re-use and recycling of water within developments will be encouraged. The surface water drainage scheme should be in accordance with Warwickshire's Surface Water Management Plan (SWMP), the non-statutory technical standards for sustainable drainage<sup>31</sup> and must be agreed with the Lead Local Flood Authority.

A contribution towards future maintenance of the planned Bell Brook flood alleviation scheme should be sought by Stratford-On-Avon District Council through Community Infrastructure Levy (CIL) or Section 106 where planned or future main river works will enable new development, which meets the policy requirements of this Plan, to be built without unacceptable risk of flooding.

## Explanation

Occasional flash flooding has occurred in the past exacerbated by poor maintenance of water courses and inadequate trash screens to protect culverts from blockage. The Environment Agency, along with Stratford District Council and Warwickshire County Council, have worked hard in recent years to achieve high standards of watercourse management and installed a number of new trash screens and these efforts are fully supported by the Parish Council.

The Main River, Bell Brook is culverted beneath part of the village of Snitterfield, along the road known as The Green. A section of the culvert partially collapsed in January 2015 and sections have collapsed in 2006 and 2013. A structural condition survey of the culvert has been undertaken which concluded that significant sections are life expired and need immediate replacement.

Repairing the culvert is no longer an effective option and the proposed main river by-pass solution includes the decommissioning of the existing culvert, removing the risk of failure and the current Health and Safety risk to the local community.

<sup>30</sup> See: http://planningguidance.communities.gov.uk/blog/guidance/flood-risk-and-coastal-change/flood-zone-and-flood-risk-tables/table-I-flood-zones/

<sup>31</sup> See: http://www.gov.uk/government /uploads/system/uploads/attachment\_data/file/415773/sustainable-drainage-technical-standards.pdf

The Environment Agency and their partners Warwickshire County Council are currently finalising the details of a new by-pass culvert behind The Green to convey Main River flows. These works are at the detailed design stage and will include stabilisation of the existing culvert and installation of drains for improved surface water drainage once it is taken out of use for the Main River.

The overall scheme will address issues created by the poor condition of the existing culvert and Snitterfield Parish Council fully supports these important infrastructure works, which it is anticipated will be completed later in 2016. The Parish Council will continue to work with Warwickshire County Council and the Environment Agency to reduce flood risk as opportunities arise.

The Bell Brook Flood Alleviation Scheme is listed in the Infrastructure Delivery Plan (Annex 1 of the Interim Adopted Core Strategy, June 2015) and on the 123 list for CIL funding.



Figure 8 Environment Agency Newsletter 26 October 2015 PAGE 40 | PRE-SUBMISSION CONSULTATION

# Policy IN3 – Highway Safety

New development in the Neighbourhood Area should allow for sufficient off-road parking and not exacerbate levels of safety particularly for pedestrians.

All new development will be expected to demonstrate that:

- a) The safety of all roads users will not be compromised;
- b) There will be no demonstrable adverse impact on the capacity and operation of the local highway network;
- c) There is adequate off-road parking to serve the development in accordance with Policy BE6;
- d) There is safe access, egress and appropriate visibility to serve the development; and
- e) Existing on-street parking problems are not exacerbated by the development.

Proposals which fail to demonstrate the above will not be supported.

#### Explanation

It is important that traffic is effectively managed within the Neighbourhood Area so that safety is ensured for all residents and road users.

At the heart of the Neighbourhood Area lies Snitterfield village centre. It has a busy hub, with the various facilities including the Shop, Pub, Church and School, all well used. Traffic through the village presents a significant issue, especially at peak times.

Given the geographical location of the Neighbourhood, and particularly given the village centre lies between the A46 and A3400, a number of the roads in the village are used as shortcuts. In particular, traffic travelling between the major A roads use the village to avoid the longer travel distances and busy interchanges in the district. Hence the Neighbourhood is exposed to higher volumes of traffic than would usually be expected, and road users, often travel at higher speed through the village. This type of traffic creates hazards to pedestrians and other road users and future development should acknowledge this challenging environment and plan to ensure the issues existing are not exacerbated

Additionally, the Neighbourhood Area has a limited bus service with no direct services to Warwick and Learnington Spa. Anyone working in Stratford or Warwick/Learnington has little choice but to use private transport. An enhanced bus service would help reduce the number of private vehicle movements through the village.

# Policy IN4 – Learning and Education

Sustaining and increasing the opportunity to access education should be delivered through the protection and expansion of the existing primary school, private nursery and the mobile library.

Proposals that positively enhance education provision or their facilities will be supported. Those which adversely affect the provision and delivery of education and learning in the Neighbourhood Area will not be supported.

#### Explanation

Snitterfield is very fortunate to have both a thriving primary school and a private day nursery. The primary school is operating at almost maximum capacity, with a few spaces only in selected year groups. There are 93 children on roll (January 2016) arranged into 4 classes covering the primary age range of 4-11 years old.

The school is situated in an historic building which combines the original Victorian building with several sympathetic additions. It accommodates four classrooms, a large hall and several additional learning spaces. Set in beautiful grounds with a playing field, the school has the added benefit of a wonderful Forest School area, to which all children have access over the year; a pond and wildlife area complete the outdoor learning space.

In addition a local provider runs a before- and after-school club on the premises, offering wrap-around care for busy families.

Preserving and enhancing these facilities is essential for local families and is supported.

On the same site there is a private nursery school, providing pre-school education for children in the age range 2 years old to 4 years old. Currently there are 35 pupils on the roll.

The buildings housing the nursery are rented from the Local Authority but are aging and in need of replacement or extensive refurbishment in the near future. Renewal would ensure continuous educational facilities from early years are maintained within the neighbourhood.

The mobile library bus service visits the village every 3 weeks and stops in three locations: Church Lane, Kings Lane and outside the Village Hall.



Snitterfield Primary School PAGE 42 | PRE-SUBMISSION CONSULTATION



Snitterfield Nursery School

# II Amenities, Leisure and Wellbeing

# Strategic Objective

To ensure that residents have excellent local facilities and access to open spaces and recreation to maintain a strong, active, healthy and vibrant community to help alleviate social isolation.

The beauty of the landscape around Snitterfield village consists of the combination of hills and agricultural/pasture land. This historic landscape feature is an essential part of the setting and must be protected. It affords the opportunity for various outdoor and indoor activities which in turn helps to create a healthy and in many cases, a social, friendly neighbourhood.

Appendix 6 provides a list of Clubs and Organisations present in the Neighbourhood Area, as at March 2016.

Development management measures should be in place to preserve the rural character of the Neighbourhood Area and encourage new facilities or enhancement of existing facilities.





Village Hall

Snitterfield Arms Public House



Methodist Church



**Snitterfield Village Stores** 

# Policy ALWI – Protecting and Enhancing Existing Community Facilities

Existing community facilities such as the village shop and pub play an important role in maintaining a strong and vibrant community.

The loss of existing community facilities will be resisted unless it can be demonstrated that the facility is no longer viable or that the facility is no longer in active use and has no prospect of being brought back into use.

Proposals which enhance and improve existing community facilities will be supported. New community facilities will be encouraged providing they are compatible with existing neighbouring uses.

#### Explanation

From the Snitterfield Neighbourhood Questionnaire in 2013, residents voted overwhelmingly in favour of retaining existing community facilities which support a strong, vibrant and cohesive community. Such facilities will be protected from inappropriate forms of development which may cause harm either directly or indirectly through new development, redevelopment or changes of use.

Any proposals which result in the loss of or harm to an existing community facility will be expected to demonstrate how that loss is mitigated i.e. through betterment or replacement.

Community venues such as sport and leisure facilities, mobile library and the village hall all offer a multitude of activities for a variety of age groups, both physically and mentally. They play an important role in bringing the community together and help to alleviate social isolation.

A list of community facilities or assets is contained in Appendix 1 of this Plan.



Large Playing Field PAGE 44 | PRE-SUBMISSION CONSULTATION

# Policy ALW2 – Protecting and Enhancing Existing Green Open Spaces

Existing green open spaces will be protected and enhanced in order to ensure a suitable quantum and quality of recreational space is available for the residents and visitors of the Neighbourhood Area.

Development proposals should ensure that all general landscape characteristics and prominent views of the landscape and important vistas and skylines are maintained and safeguarded i.e. conserve views to and from higher slopes, skylines and sweeping views across the landscape.

Refer also to Policy NE4 and NE5

#### Explanation

Good quality open space positively affects the quality of life and personal wellbeing of residents and visitors and is an important feature of the local environment and the rural and open aspect of the neighbourhood. In addition, on the fringes of the Neighbourhood Area, open spaces are equally important and help to give a feeling of spaciousness and each aspect offers a unique variation. From the Snitterfield Neighbourhood Questionnaire in 2013, residents were emphatically in favour of the protection of open green spaces, the green belt and watercourses.

The green fingers of land within the village of Snitterfield and on the edge of its boundary are unique features of Snitterfield and characterise the village. These pieces of open land bring the countryside close and afford views across fields to the skyline formed by the surrounding hills. Snitterfield is fortunate to have an excellent system of footpaths providing easy access to the countryside which, in addition to acting as wildlife habitats and wildlife corridors, makes an important contribution to the health and wellbeing for residents and visitors alike.

# Policy ALW3 – Encouraging Safe Walking and Cycling

The Neighbourhood Area has a wealth of public rights of way which circle parts of the village and offer exceptional views into and out of the village. These should be protected, and where possible enhanced, expanded and positively utilised in all new development.

All new developments must demonstrate how walking and cycling opportunities have been prioritised.

Proposals which either adversely affect existing walking, including dog walking routes, or fail to encourage appropriate new walking and potential cycling opportunities will be resisted.

To encourage residents to use an alternative to cars, proposals should demonstrate an emphasis on safe, convenient and well maintained footpaths and where possible, include any opportunities for cycle routes.

#### Explanation

Public footpaths and bridleways are an important part of our heritage and have been used over centuries. They continue to be a key means of linking our settlements with the surrounding countryside. Ref Figure 6

These Public Rights of Way and walking and cycling routes within the villages which give access to schools, shops and other amenities, should be protected and enhanced where possible. The encouragement of walking and cycling is a key part of improving the health and wellbeing of our communities and of reducing our carbon emissions.

Existing extensive footpaths linking Public Rights of Way are a key feature of the local landscape and should not be adversely affected by development. New development should not reduce this amenity currently enjoyed by the 'public route users' either physically or visually.

# Policy ALW4 – Sports and Recreation

Existing formal and informal sport and recreational facilities in the Neighbourhood Area will be protected, enhanced and expanded where appropriate.

The long term future of the Sports Club will be enhanced through the implementation of Policy SSAI.

#### Explanation

Within the Neighbourhood Area, there are a variety of sporting facilities on offer for all ages. In addition to the existing Snitterfield Sports Club, which offers tennis, bowls, football, netball and a cricket pitch, there are a number of other sporting clubs, namely two golf clubs, a gliding club, clay pigeon shooting, coarse fishing pools and a hotel equipped with a gymnasium and leisure facilities.

The Sports Club has a large function room with a kitchen, a bar, a snooker room and changing room, as well as a members' bar. It also benefits from having a purpose-made skittles alley. However, the building is outdated and requires modernisation or re-building. This Neighbourhood Plan supports the concept of new and improved sports facilities for the Neighbourhood Area.

One major problem is a lack of facilities for young people, which is exacerbated by the lack of public transport to enable them to reach places where they can meet friends. The Sports Club facility only goes a small way in fulfilling the needs of youngsters by encouraging sporting activity. However, if the neighbourhood is to avoid groups of youngsters potentially being involved with anti-social behaviour, their needs have to be addressed.

#### Policy ALW5 – Allotments

Any development proposal that would result in the partial or entire loss of an existing allotment within the Neighbourhood Area will not be supported unless it can be clearly demonstrated that there would be a positive improvement to existing provision or a net increase in provision elsewhere.

#### Explanation

Allotments have been a feature of the village landscape for many years and are sited on land to the rear of The Green, accessed via a track, and represent an important green facility. The land is owned and managed by the Parish Council.

The Allotments are designated Local Green Space under Policy NE4.

Their social, economic, environmental and wellbeing value is enormous. Twelve plots are available to rent and in the first instance are offered to residents. Plots are currently in demand and are now well tended and productive with the growing of organic produce being encouraged. They provide opportunities for physical and mental exercise as well as being a source of nutrition and social wellbeing. Unfortunately without the facility of running water, the growing of produce is seriously hampered in dry weather conditions.

PAGE 46 | PRE-SUBMISSION CONSULTATION

# **12 Specific Site Allocations**

Two brownfield sites are identified for limited housing developments.

## Policy SSAI – Snitterfield Sports Club

The site is shown in Figure 9 and lies within the village boundary line shown around the existing clubhouse and its car park, adjacent to the Wolverton Road.

Development on this brownfield site should, in order to follow the established form of development, provide in part a linear layout of terraced homes, created along the road frontage.

A carefully designed scheme of up to a maximum of 9 dwellings, of 2 and 3 bedrooms, would be acceptable, providing the form of development stated is respected. Building heights should be commensurate with surrounding properties, taking into account the elevated position, and the fact that the site is on the edge of the village boundary. In this instance, the roof pitches could reflect neighbouring development and be of shallower pitch rather than follow Policy BE3

Parking provision should be 2 spaces per property as per Policy BE6. Additionally, provision should be made for a minimum of 2 disabled parking spaces, for users of the sporting facilities.

#### Explanation

The Sports Club is seen as a desirable and essential part of the Community, as noted in Policy LW4. The current building is outdated and is not viable to maintain beyond the short term.

In order to retain this vital asset and enhance facilities for users and safeguard the provision for future generations, the re-use of the existing brownfield site for housing development, bounded by the existing Tennis Courts, to the east, Bowling Green to the south and Wolverton Road to the west, could provide essential funds to invest in a new clubhouse building.

As per policy H5, the responses to the residential questionnaire in 2013 showed that the market housing mix requirement is predominantly for 2 and 3 bedroom houses.

Any scheme will be subject to a viability appraisal to ensure the delivery of the new sports facilities.

As per the explanation given with policy BE2, building heights should be lower towards the edge of the village to assist in the assimilation of new development into the surrounding countryside/landscape.



Figure 9 Snitterfield Sports Club

© Crown Copyright. All rights reserved. 0100030484



Snitterfield Sports Clubhouse PAGE 48 | PRE-SUBMISSION CONSULTATION



Snitterfield Bowling Green

# Policy SSA2 – Land Adjacent to Telephone Exchange, Bearley Road

The site shown in Figure 10, is a brownfield site, lying within the village boundary.

Policy H2 prioritises the re-use of brownfield land. A small scheme of housing of up to 3 dwellings would be acceptable. The scheme would need to utilise the existing access from Bearley Road.

#### Explanation

The NDP wishes to promote the re-use of previously developed land in line with policy H2. This site has an historical use as garaging, and these have now been removed. This leaves an area of land that would provide a suitable site for new homes.

It is implicit in National Planning Policy and supported by the Neighbourhood Plan to reuse previously developed land as a priority and to maximise use of brownfield sites to deliver housing. This land is in a highly sustainable location, close to the centre of the Village, near to local amenities. The land is situated in a discrete location and ideally suited to redevelopment.



Figure 10 Land adjacent to Telephone Exchange

© Crown Copyright. All rights reserved. 0100030484



Site looking east



Site looking west PAGE 50 | PRE-SUBMISSION CONSULTATION

# Appendix I Community Assets and Listed Buildings

#### Community Assets:

- Snitterfield Stores
- Public House Snitterfield Arms
- Snitterfield Nursery School
- Snitterfield Primary School (WCC)

#### Listed Buildings (Grade 1):

Church of St James The Great, Church Road, Snitterfield

#### Listed Buildings (Grade 11):

Lower Ingon Farmhouse, Ingon Lane, Ingon

Barn approximately 50 Metres North of Lower Ingon Farmhouse

Kennel and attached wall and railings and gate, 40 metres North North West of Lower Ingon Farmhouse

Stable and cow shed, approximately 45 metres North North West of Lower Ingon Farmhouse

Stable and outbuilding, approximately 40 metres North North East of Lower Ingon Farmhouse

The Dower House and attached cottage and outbuilding, Church Road, Snitterfield

Tudor House, Church Road, Snitterfield

Wall Extending Approximately 45 metres along the North East boundary of Tall Wall, Church Road, Snitterfield

Barn with attached buildings approximately 18 metres South West of Hollow Meadow Farmhouse (not included), Kings Lane, Hollow Meadow, Snitterfield

Cart Shed approximately 18 metres West of Hollow Meadow Farmhouse (not included), Kings Lane, Hollow Meadow, Snitterfield

Obelisk, approximately 150 metres West of Welcombe Bank Farm

Heath End Farmhouse, Heath End

Numbers I and 2 Heath End Cottages, Heath End

The Old Cottage, Brookside, Snitterfield

- Sports Club
- Snitterfield Methodist Church
- Church of St James The Great

Holly Cottage, Church Road, Snitterfield

Jasmine House, Church Road, Snitterfield

Outbuilding immediately North East of Saddlers on Park Lane, Church Road, Snitterfield

Park Cottages Numbers 1 and 2 and 3 and 4 and Keepers Cottage, Church Road, Snitterfield

Park House, Church Road, Snitterfield

Park View, Church Road, Snitterfield

Saddlers, Park Lane, Snitterfield

Pigeon Green, Pigeon Green, Snitterfield

Avebury, Smiths Lane, Snitterfield

Fern Cottage and Fernside, Smiths Lane, Snitterfield

The Gables, Smiths Lane, Snitterfield

The Pigeon House attached to The Wolds (The Wolds not included), The Green, Snitterfield

Wyvern and Wolds Cottage and Barn Cottage approximately 25 metres South West of The Wolds (not included), The Green, Snitterfield

Marraway Farmhouse, Warwick Road, Heath End

Barn and attached stable and cow house approximately 10 metres South of Marraway Farmhouse, Warwick Road, Heath End

Glebe Farmhouse and attached cottage, Wolverton Road, Snitterfield

# Appendix 2 Sites of Special Scientific Interest (SSSI)

Snitterfield Parish, the Neighbourhood Area, has the following SSSIs

- Snitterfield Bushes and Bearley Bushes SSSI
- Sherbourne Meadows SSSI
- High Close Farm SSSI

#### Snitterfield Bushes and Bearley Bushes SSSI

Snitterfield Bushes and the nearby Bearley Bushes were once part of a larger area of semi-natural broadleaved woodland that has been split by a war-time airfield. The site has been selected as an example of two types of woodland now scarce in Warwickshire. The rich ground flora contains several species uncommon in the county. The site is also important for its butterflies.

The site is predominantly a Pedunculate Oak and ash woodland with a hazel understorey. It was heavily cut over about 40 years ago and much of the woodland now consists of even-aged ash and Silver Birch with occasional standards of Pedunculate Oak. Despite this disturbance, two types of woodland associated with Pedunculate Oak can be recognised: ash with Field Maple, in both parts of the site and small areas of ash with Wych Elm in Bearley Bushes.

The diverse shrub layer is dominated by hazel with frequent Field Maple, Wayfaring Tree, Guelder Rose and dogwood. The field layer is dominated by bluebell and bramble, but is very rich and includes several species with restricted distribution in Warwickshire; these are Herb-Paris and several orchids including Early-purple Orchid, Greater Butterfly-orchid and Broad-leaved Helleborine.



Bluebells in Snitterfield Bushes. Photo: Stephen Clarkson PAGE 52 | PRE-SUBMISSION CONSULTATION

#### Sherbourne Meadows SSSI - the SSSI straddles the Parish border.

Unimproved neutral grassland is associated with neutral clays and alluvial oils which have not been subject to alteration through the use of fertilizers, slurry and herbicides. Characteristically, it is botanically species-rich and supports many birds and insects. The grasslands are managed either as hay meadows or pastures and intensive agricultural practices are the main threat. The Habitat Statement in the UK Steering Group Report on Biodiversity 1995 estimated that less than 15000ha of species-rich neutral grassland survived in the UK; this sub-region is likely to have lost in excess of 95% of this habitat resource over the past 100 years. Meadows are usually small (1-3ha) and occur singly, or in small groups, where they may be separated by established hedgerows, in an otherwise intensively farmed landscape. Baseline data from the 1998-2001 Habitat Biodiversity Audit recorded that about 185ha of unimproved neutral grassland existed in Warwickshire, Coventry and Solihull. In 2014 the total resource within Sites of Special Scientific Interest (SSSI) was 73.49 ha on 22 sites. Sherbourne Meadows SSSI is the largest of these sites with 19.16 ha.

Sherbourne Meadows comprises a series of eight adjoining unimproved fields lying on either side of Sherbourne Brook. Seven of the fields have a long history of management as hay meadows, the other is now grazed. Five of the fields along the brook, on alluvium overlying the Mercia Mudstone, have a vegetation characteristic of Meadow Foxtail – Great Burnet flood meadow. The other three fields on higher land not adjoining the brook have ridge and furrow topography and overlie Mercia Mudstone. Their herb-rich neutral grassland vegetation is of the Common Knapweed – Crested Dog's-tail meadow and pasture type.

There is evidence that in the nineteenth century these grassland types were widespread and common in some parts of Britain, particularly in the Midlands and also southern England in the case of flood-meadows. In the twentieth century, however, they have declined very severely as a result of agricultural improvement.

The extent of flood meadows has been further reduced by neglect of common meadow rights and from gravel extraction. Sherbourne Meadows is the largest area of unimproved neutral grassland in Warwickshire.

The award associated with the Meadow Foxtail – Great Burnet community is species rich with a great diversity of herbs. It shows some variation in composition throughout the site due to local drainage conditions. Sixteen species of grass have so far been recorded and characteristically no single one of them appears dominant. The density of herbs in the sward is exceptionally high with Great Burnet Sanguisorba officinalis, Ribwort Plantain Plantago lanceolata, Common Knapweed Centaurea nigra, Red Clover Trifolium pratense and Meadow Buttercup Ranunculus acris all generally abundant. Other species characteristic of this grassland which occur frequently include Quaking-grass Briza media, Meadowsweet Filipendula ulmaria, Meadow Vetchling Lathyrus pratensis and Rough Hawkbit Leontodon hispidus. The Common Knapweed – Crested Dog's-tail community on the higher fields away from the brook also has a herb-rich sward which is low growing and especially tight on the ridges. The community is the Lady's Bedstraw Galium verum type sub-community having Lady's Bedstraw present as an occasional and Yellow Oat-grass as a frequent component of the sward. Twelve species of grass have so far been recorded, none of which shows overall dominance. Amongst the herb species in the sward there is a high proportion of leguminous herbs with Common Bird's-foot-trefoil Lotus corniculatus, White Clover Trifolium repens and Red Clover being the most abundant species. Other species which are frequent include Common Knapweed, Ribwort Plantain, Meadow Buttercup, Bulbous Buttercup Ranunculus bulbosus and Yellow Rattle Rhinanthus minor. In places a marked zonation exists between the two neutral grassland communities.

Mature hedges with large hedgerow trees, particularly along the brook, serve to protect the site from surrounding improved fields and provide additional habitats for wildlife.

#### High Close Farm SSSI - a Geological Conservation Review Site

This site provides unique evidence for a large part of the classic Pleistocene stratigraphy of the Midlands, as described in the Coventry-Rugby area. It shows a tripartite sequence which has been recognised over a wide area, comprising a thick basal gravel (Baginton-Lillington Gravel), an overlying sand (Baginton) Sand and a capping of clays and silts (Wolston Series). The gravel at this site contains more Jurassic material than is typical, suggesting the involvement of a tributary to the main Baginton Gravel river. The upper deposit at Snitterfield is exceptional. It comprises strongly laminated (possibly varved) clay and silt, passing upwards into structureless clay near the modern land surface (perhaps disturbed by soil processes). This laminated deposit would conventionally be attributed to deposition in Glacial Lake Harrison, which is thought to have covered a large part of the Midlands during the Wolstonian Glacial Period. Adjacent sections at Snitterfield were of major importance in the original descriptions of Lake Harrison, while the present site provides probably the best exposures of these glacio-lacustrine deposits ever to have existed.

There is considerable controversy at present about the glacial stratigraphy of the Midlands, the extent of Lake Harrison, or even whether a single large lake existed at any one time. The Snitterfield site provides vital evidence for the debate and will be of major significance for future research.



White Admiral (male), Snitterfield Bushes. Brown Long-eared Bats, Heath End. Photos: Stephen Clarkson PAGE 54 | PRE-SUBMISSION CONSULTATION

# Appendix 3 Ecosites

# The most valuable ecosites are the brooks (Bearley Brook, Bell / Sherbourne Brook, etc.) and the larger ponds:

- I The two ponds in the village public footpaths, easiest to access from Church Road
- 2 The fishing ponds along Ingon Lane free access
- 3 Luscombe Farm reservoir and pond private land, but visible from public footpath between Luscombe Farm and Wolverton
- 4 The large pond near Radcote Farm and A46 access for fishermen, but visible from the Monarch's Way public footpath
- 5 Ponds belonging to High Close Farm private land, opposite garden centre in Black Hill.

#### The second most valuable ecosites are the small woods or copses:

- 6 Heath End Plantation public footpath through, starting from Heath End Lane
- 7 Wood East of Heath End Plantation private land, but visible from public footpath from Heath End Lane to Northbrook
- 8 Wood West of Luscombe Farm private land, visible from public footpath from Luscombe Farm to Wolverton
- 9 Wayfield Gorse private land, but visible from the road. South of Gospel Oak Lane
- 10 Two woods along path from A46 to the obelisk.

#### There are also other ecosites:

- II Public footpath along Bell Brook from Norton Lindsey Road to Heath End
- 12 Heath End, Briery Land public footpaths
- 13 The area around the obelisk on Welcombe Hill public footpaths, in and outside The Welcombe Hills and Clopton Park Nature Reserve
- 14 The orchards public footpaths.

# Appendix 4 Recommended native trees and hedges to be used

in gardens From The Royal Horticultural Society (rhs.org.uk).

## Native trees

- Acer campestre (field maple)
- Betula pendula (silver birch)
- Corylus avellana (hazel)
- Ilex aquifolium (common holly)
- Sorbus aucuparia (rowan)

#### There are many more native trees on the web site.

## Native hedging

- Acer campestre (field maple)
- Crataegus monogyna (hawthorn)
- Ilex aquifolium (common holly)
- Ligustrum vulgare (wild privet)
- Prunus spinosa (blackthorn, sloe)

# **Appendix 5 Recorded Bird Species**

The rich biodiversity of the Neighbourhood area (Snitterfield Parish) is shown by the high number of species recorded. The list shows all the 114 bird species recorded in the last ten years up to December 2015. The records are from the BTO Bird Atlas 2007-11 survey, and complemented by local birdwatchers. Key: B breeding, W only during migration and winter, r rare, n Notable Birds. The Notable Birds list is produced by Warwickshire Biological Records Centre and contains bird species from BAPs, Red and Amber listed bird species (updated Dec. 2015), and NERC Act S.41, Wildlife & Countryside Act.



Siskin (male) on feeder. Photo: Claes Martenson



Buzzard, Heath End. Photo: Stephen Clarkson



Blue Tit feeding young (top), Heath End. Photo: Stephen Clarkson PAGE 56 | PRE-SUBMISSION CONSULTATION



Swallow feeding young (bottom), Heath End. Photo: Stephen Clarkson

#### Waterfowl

Mute Swan Bn Whooper Swan Wrn Greylag Goose Bn Canada Goose B hybrid Canada x Greylag Goose r Mallard Bn Mallard (Domestic) Tufted Duck B Shoveler rn Wigeon Wrn Teal n Goosander r

#### Gamebirds

Red-Legged Partridge r Grey Partridge Brn Pheasant B

#### Herons and relatives

Cormorant Grey Heron

#### Grebes

Little Grebe B Great Crested Grebe B

#### **Birds of Prey**

Red Kite rn Buzzard B Sparrowhawk B Kestrel Bn Hobby rn Peregrine Falcon r Merlin Wrn

#### **Coots and relatives**

Moorhen B Coot B

#### **Waders**

Golden Plover W Lapwing Bn Woodcock rn Snipe Wrn Green Sandpiper Wrn

#### Gulls

Black-Headed Gull n Common Gull n

Herring Gull n Great Black-Backed Gull Wrn Lesser Black-Backed Gull n

#### Terns

Common Tern rn

#### **Pigeons and Doves**

Feral Pigeon B Stock Dove Bn Woodpigeon B Collared Dove B

# Cuckoos

Cuckoo rn

# Owls

Barn Owl r Short-Eared Owl Wrn Tawny Owl Bn Little Owl B

#### Swifts

Swift B

**Kingfishers** Kingfisher n

#### **Woodpeckers**

Green Woodpecker B Great Spotted Woodpecker B Wryneck Wrn

#### **Perching Birds:**

#### Crows

Magpie B lay B Jackdaw B Rook B Carrion Crow B Raven B

#### Crests

Goldcrest B

#### Tits

Great Tit B Coal Tit B Blue Tit B Marsh Tit Brn

# Larks

Skylark Bn

#### **Swallows and Martins**

Sand Martin r Swallow B House Martin Bn

#### **Long-Tailed Tits** Long-Tailed Tit B

#### **Warblers**

Garden Warbler Blackcap B Whitethroat B Lesser Whitethroat B Sedge Warbler Br Grasshopper Warbler rn Reed Warbler Br Willow Warbler Brn Chiffchaff B

#### Wrens and relatives

Wren B Nuthatch B Treecreeper B

# **Starlings**

Starling Bn

#### **Chats and relatives**

Robin B Redstart rn Wheatear r Whinchat Wrn Stonechat r Spotted Flycatcher Brn

## **Thrushes** Song Thrush Bn

Tufted Duck pair, Snitterfield Ponds. Photo: Stephen Clarkson

# Redwing Wn

Mistle Thrush Bn Fieldfare Wn Blackbird B

#### Accentors

Dunnock Bn

#### **Sparrows**

House Sparrow Bn Tree Sparrow Bn

## **Pipits and Wagtails**

Meadow Pipit rn Tree Pipit Wrn Yellow Wagtail rn Grey Wagtail Bn Pied/White Wagtail B

## Finches

Chaffinch B Brambling Wrn Linnet Bn Twite Wrn Lesser Redpoll Wn Goldfinch B Greenfinch B Siskin Bullfinch Bn Common Crossbill Wr

#### **Buntings**

Reed Bunting Bn Yellowhammer Bn Corn Bunting rn

# Appendix 6 Clubs and Organisations

Snitterfield Websites www.snitterfield.com, www.facebook.com/groups/snitterfield

# The latest contact details for all the Clubs and Organisations listed below can be found on the Snitterfield Website at: www. snitterfield.com/listoforganisations/

#### Ist Bearley and Snitterfield Scout Group

Beavers (6-8yrs) meet Thursday, Cubs (8-10.5yrs) meet Tuesday, and Scouts (10.5-14yrs) meet Friday at the Scout Hut between Bearley and Snitterfield. **bearleyandsnitterfield@gmail.com** 

#### Fairtrade in Snitterfield

Raising the profile of Fairtrade producers. Traidcraft events throughout the year, and at the fete and Christmas bazaar.

#### Friends of Snitterfield School (FOSS):

A Parent Teacher Association which, through a network of activities, provides extra resources for our village school. Meet once a month, usually the second week, alternating Monday or Tuesday at 7:30pm in the Snitterfield Arms. Charity number 1049837. www.facebook.com/groups/friendsofsnitterfieldschool

#### Friends of Snitterfield Village Hall

Friends raise funds for capital expenditure items requested by the Village Hall Management Committee. Members of Friends contribute an annual subscription of  $\pounds 12.00$  per person. We have a monthly draw, paying out a first prize of  $\pounds 15.00$  and a second prize of  $\pounds 10.00$ . Results are published at the Annual Village Meeting.

Methodist Church http://www.midwarkscircuit.org.uk/

#### Neighbourhood plan committee www.snitterfield.com/listoforganisations/

#### **Rag-Tag Toddler Group**

The group is run by parents for parents and all parents, grandparents and carers with children from birth up to the age of four years are welcome. All children need to have a parent or carer staying with them at all times.

Meet each Monday at Snitterfield Village hall 9.45-11.45am. Cost: £1.50 to include drinks, snacks and craft (each additional child 50p).

#### **Snipe Magazine**

*Snipe* is a village newsletter published three times a year, produced and distributed by volunteers. Articles, news and comments by residents of Snitterfield are always welcome, as are donations towards the printing costs.

#### Snitterfield Actioning Climate Change (SACC)

Award-winning voluntary group tasked with reducing the carbon footprint of Snitterfield. SACC meet regularly, usually on the first Thursday of the month at 8pm in the village hall (check website for changes). Our meetings are lively and fun. All welcome. Volunteers needed and very welcome. www.snitterfieldacc.org

#### **Snitterfield Garden Club**

Meetings held in Snitterfield Village Hall, first Tuesday of every month (except August). Membership £10 per annum, superb speakers, garden visits/parties, day outings, organised holidays, affiliated to RHS. Meetings are fun and light-hearted. Members are encouraged to participate and contribute cuttings and take their turn to organise refreshments, which is the key to the club's success. www.snitterfieldgardenclub.org





Jubilee celebrations at the Village Hall PAGE 58 | PRE-SUBMISSION CONSULTATION

Consultation on the Neighbourhood Plan in the Village Hall

#### **Snitterfield Neighbourhood Watch**

The aim of our Neighbourhood Watch is to help you protect yourself and your property and to reduce the fear of crime in our community through improved home security, greater vigilance, fostering community spirit and better communication. **Coordinator: www.ourwatch.org.uk** 

#### **Snitterfield Nursery School**

#### Snitterfield Nursery School Ltd. A Social Enterprise

A nursery school that aims to help children to become confident, proud, life-long learners whilst taking account of the Early Years Foundation Stage, discovering and building on each child's unique gifts and talents in a happy, safe, rich and stimulating environment supported by experienced staff. **Head of Nursery: www.snitterfieldnursery.co.uk** 

#### **Snitterfield Parish Council**

The council members are available to help and assist in any parish-related issues and are bound by the Code of Conduct for Parish Councillors. Parish Clerk - snitterfieldpc@outlook.com, www.snitterfield.com/parishcouncil

#### Snitterfield Playground Area Renovation Team (SPLART)

A group of villagers looking to raise funds to improve the two village play areas. snitterfieldplayarea@yahoo.com

#### **Snitterfield Primary School**

Volunteers welcome, subject to clear CRB. 01789 731301, email: admin2046@welearn365.com, www.snitterfieldschool.org.uk

#### **Snitterfield Residents Against Flooding**

A residents' association set up to empower Snitterfield residents who have been directly or indirectly affected by flooding. The group works to support the Parish Council Flooding Sub Committee in addressing the flooding issue in the village and acts as a conduit to disseminate information from governmental bodies by organising meetings and communications.

#### **Snitterfield Sports Club**

A members' club with a bar serving real ales/lagers/wines/soft drinks. The bar is open 7pm to 11pm Monday to Friday, and from 12.00 to 11.00 pm on Saturday and Sunday. There are both SKY and BT Sports available, a function room that can seat approximately 80 and a skittles alley. The Sports Club organises the village bonfire and also runs a bar at the village fete. New members are always welcome. Club Stewards 01789 731731, email: snipebar@gmail.com

The club comprises the following sports sections:

**Snitterfield Tennis Club** LTA-affiliated tennis club with three floodlit courts offering competitive and social tennis. Ladies, Gents and Mixed teams play in local leagues. Open (to members) club session Sundays at 4pm. New members always welcome and competitively priced membership available.

**Snitterfield Cricket Club** If you are interested in playing non-league friendly cricket, 40 overs on Sundays and 20 overs on Wednesday evenings, give us a call. Ten weeks of winter net practice start at the end of January every year. All ages welcome.

**Snitterfield Bowls Club** Family-friendly bowling club, playing both social and competitive bowls. Outdoor season April-September. Shortmat (indoor) October-March. New bowlers of all ages welcome.

Snitterfield Junior Football Club Running under 10s, under 11s and under 12 age groups in local football leagues.



Garden Club Open Evening and Produce Show



Village Fete on the playing field

#### **Snitterfield Telephone Box**

Working to rejuvenate the telephone box in Smiths Lane to create an information point and book exchange.

We hope to incorporate as many ideas from residents as is feasible within the small space and if anyone would like to be involved please let us know.

#### **Snitterfield Village Cinema**

The rural cinema is a community-based project run by Stratford District Council (SDC). It was set up in 2007 by the Parish Council as a way of bringing services to our community in Snitterfield and is coordinated by a member of the Village Hall Management Committee. The films are suggested by those who attend the cinema and a list compiled by the SDC which is then voted on by all the villages within the scheme. The winning title is then screened for that month. Films are generally screened on the second or third Sunday of the month but this can vary. If we have enough interest we show a children's film at 3pm and then an evening film at 7pm.

See the contact details on www.snitterfield.comt for information or to join the cinema email list.

#### **Snitterfield Village Fete Committee**

Voluntary committee comprised of representatives from various village groups as well as individuals. email: snitterfieldfete@gmail.com, web: www.snitterfieldfete.com

#### Snitterfield Village Hall Management Committee (VHMC)

Snitterfield Village Hall is in the heart of the community and used by local groups for meetings as well as being an ideal venue for parties and functions. The day-to-day running of the hall is under the care of the VHMC, which maintains the fabric of the building on behalf of the Parish Council through the hiring facilities and fundraising. Bookings 07501416221

#### **Snitterfield Village Volunteers**

Could you spare just a little time once or twice a year a year to help support village events like the fete and bonfire night? By adding your name to the volunteers list you will be emailed a couple of times a year, when help is required. This can be anything from car park marshalling to manning a stall at the village fete for an hour or two. No obligation required, just a willingness to help when possible for you. Your details will be logged and you will be contacted via group email when extra help is needed. snitterfieldvolunteers@gmail.com

#### **Snitterfield Women's Institute**

Information on the WI is on the Snitterfield website and WI information on the WI website. The WI provides women with educational opportunities and the chance to build new skills, to take part in a variety of activities and to campaign on issues that matter to them and their communities. Meetings are held on the second Wednesday of the month in the Village Hall at 7.45pm and there is usually a speaker, demonstration or activity.

#### Speeding in the Village

At last YOU have the opportunity to do something about this. We need six volunteers from Snitterfield to be trained by the police in the use of speed guns. We can then face head-on this perpetual problem, particularly in Smiths Lane and School Road/Wolverton Road. Clerk to the Parish Council, snitterfieldpc@outlook.com

#### **St James the Great Church**

Services, Baptisms, Weddings, Funerals. The aim is to encourage a personal Christian faith. For Sunday and weekday services see The Link or notices inside/outside church.

#### **Stratford Gliding Club**

Gliding is for just about everyone who has the time and the inclination, and we welcome anyone who is interested in joining us in our favourite hobby.

Bearley Road, Snitterfield, 01789 731095

#### The Link Magazine

The Link is the Parish Magazine of St James the Great Church, Snitterfield and St Mary the Virgin Church, Bearley. It is published eleven times per year and is used to disseminate relevant information and advertisements to the two village communities.

#### **The Parish Church Bellringers**

We ring the six bells of the Parish Church for the principal services on Sundays and the major festivals of the church; usually from 10.30am for the 11am service on most Sundays. We practise weekly on Thursday evenings between 7.30pm and 9pm.

#### The Snitterfield Thursday Club

Friendly, welcoming and enjoyable get together on the first Thursday of the month, Village Hall 2.30 until 4 pm. Speakers, outings, cups of tea and cakes! Transport available within the village. The Thursday Club has been part of Snitterfield village life for at least 40 years, new members always very welcome. Cost is  $\pm 10$  a year, which usually includes a free summer day outing to the seaside.

#### **Snitterfield Youth Club**

The Youth club is open for all for 10-16 year olds and it is held at Snitterfield Sports Club every 3 weeks on a Thursday or Friday night. It runs from 6.30-9pm, with 6.30-7pm being Chess Club – a chance to quietly play chess, chat and catch up before Youth club starts. The open mic element is great for confidence building and performances range from poems, magic tricks, song, dance, jokes, improv, jamming etc. There is a bar for drinks and snacks.

We have a pool table, skittles, darts, table tennis, cards. The PA and mics, keyboard, guitar, ukulele and percussion and chess boards are provided. Feel free to pop along and try it out. We have a lot of fun. £2.00 on the door.

## Acknowledgements

This plan was created by the Snitterfield Neighbourhood Development Plan Group, working on behalf of the Parish Council. Group members were:

Ole Schmidt-Hansen (Chair) Cathy Kimberley\* (Secretary) Graham Barker Paul Blanchard\* Pat Cox\* Mark Donald Jenny Jones Claes Martenson Caroline Noble Duncan Parker Meryl Rice David Robotham Neil Pearce of Avon Planning Services, Independent Planning Consultant who provided invaluable help and advice to the group

\*Parish Councillor Former members: Gerry Stammers, John Fitchford, Phil Briggs

Photographs are from members of the plan group unless otherwise indicated.

The preparation of the Neighbourhood Plan has been supported through grants awarded by Locality and Groundwork UK on behalf of the Community Rights Programme, funded by the Department for Communities and Local Government, as well as an award from Stratford District Council, and funding from the Parish Council.

Special thanks are due to Ginny Crow for her generous help in the production of this plan.

