

## **Core Strategy**

## **Proposed Submission Version**



September 2014













## Proposed changes to the Proposals Map in the Stratford-on-Avon District Local Plan Review

A Development Plan Document to be submitted to the Secretary of State is required to show how the Proposals Map in the current adopted Plan would be affected by the provisions of the new Plan once it is adopted.

The following maps show how the provisions of the Proposed Submission Core Strategy (including Proposed Modifications) would affect the Proposals Map in the Stratford-on-Avon District Local Plan Review, insofar as they relate to 'saved' policies in that Plan.

It should be noted that Regulation (9) now uses the term 'Policies Map' rather than 'Proposals Map'.

### A. Green Belt

The following boundaries of the Green Belt are proposed to be amended in accordance with Policy CS.10:

- Land east of Birmingham Road, Stratford-upon-Avon
- · Land north of Arden Road, Alcester
- Land at Gorcott Hill, Mappleborough Green

### B. Special Landscape Areas (SLA)

The following boundaries are proposed in accordance with Policy CS.12:

- Arden SLA proposed boundary
- Cotswold Fringe SLA proposed boundary
- Feldon Parkland SLA proposed boundary
- Ironstone Hills SLA proposed boundary

### C. Areas of Restraint (AoR)

The following boundaries are proposed in accordance with Policy CS.13:

- Alcester AoR proposed boundary
- Bidford-on-Avon AoR proposed boundary
- Kineton AoR proposed boundary
- Shipston-on-Stour AoR proposed boundary
- Southam AoR proposed boundary
- Wellesbourne AoR proposed boundary

### D. Retail Development and Main Centres

The following Town and Village Centre boundaries are proposed in accordance with Policy CS.22:

- Stratford-upon-Avon proposed town centre boundary
- Alcester proposed town centre boundary

- Bidford-on-Avon proposed village centre boundary
- Henley-in-Arden proposed town centre boundary
- Kineton proposed village centre boundary
- Shipston-on-Stour proposed town centre boundary
- Southam proposed town centre boundary
- Studley proposed village centre boundary
- Wellesbourne proposed village centre boundary

### E. Proposed Site Allocations

The following allocations are proposed:

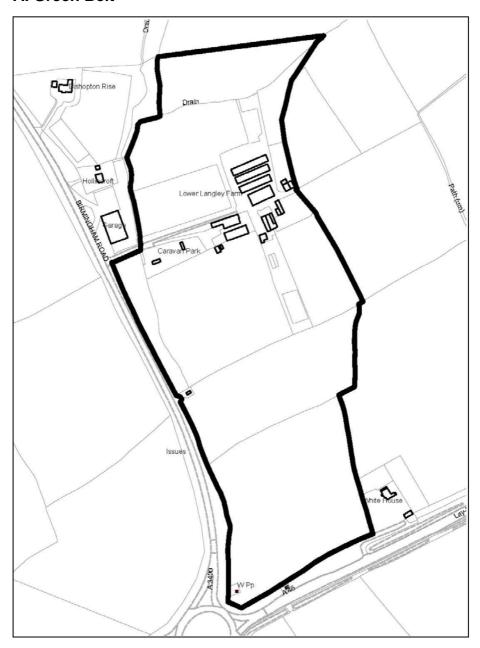
- Proposed Site Allocation: Stratford-upon-Avon Regeneration Zone (see Proposal SUA.1)
- Proposed Site Allocation: South of Alcester Road, Stratford-upon-Avon (see Proposal SUA.2)
- Proposed Site Allocation: East of Birmingham Road, Stratford-upon-Avon (see Proposal SUA.3) \*
- Proposed Site Allocation: North of Allimore Lane, Alcester southern part (see Proposal ALC.1)
- Proposed Site Allocation: North of Allimore Lane, Alcester northern part (see Proposal ALC.2)
- Proposed Site Allocation: North of Arden Road, Alcester (see Proposal ALC.3) \*
- Proposed Site Allocation: West of Banbury Road, Southam (see Proposal SOU.1)
- Proposed Site Allocation: West of Coventry Road, Southam (see Proposal SOU.2)
- Proposed Site Allocation: New Settlement at Gaydon/Lighthorne Heath (see Proposal GLH)
- Proposed Site Allocation: Winyates Green Triangle, Mappleborough Green (see Proposal REDD.1)
- Proposed Site Allocation: Gorcott Hill, Mappleborough Green (see Proposal REDD.2) \*

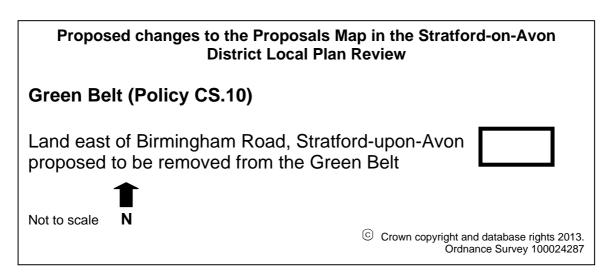
It should be noted that it is intended to show the following on the Policies Map:

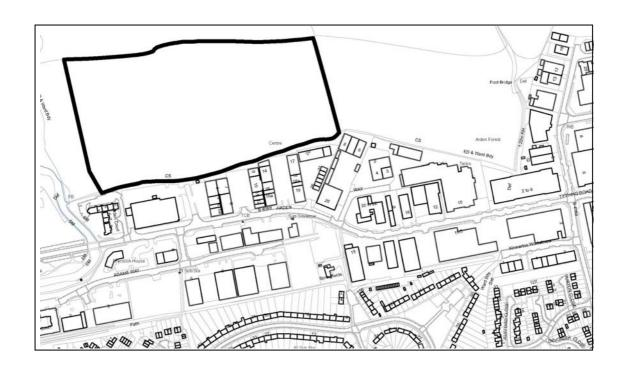
- Flood Risk areas as defined by the Environment Agency
- High Speed Two safeguarding as specified in the HS2 Safeguarding Directive
- Built-Up Area Boundaries (BUAB) for Stratford-upon-Avon and the Main Rural Centres
  updated from the Proposals Map in the District Local Plan Review to include sites
  subsequently completed or with planning permission on the edges of these settlements.
  Sites at existing settlements that are confirmed as allocations upon adoption of the Core
  Strategy will be included within the BUAB.

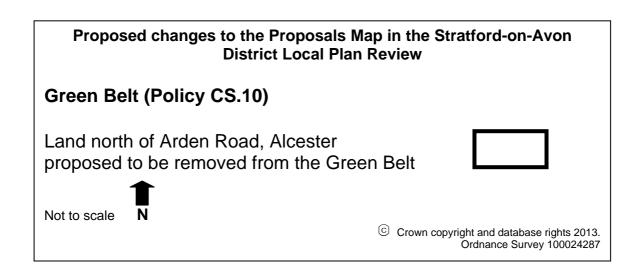
<sup>\*</sup> Site proposed to be removed from the Green Belt

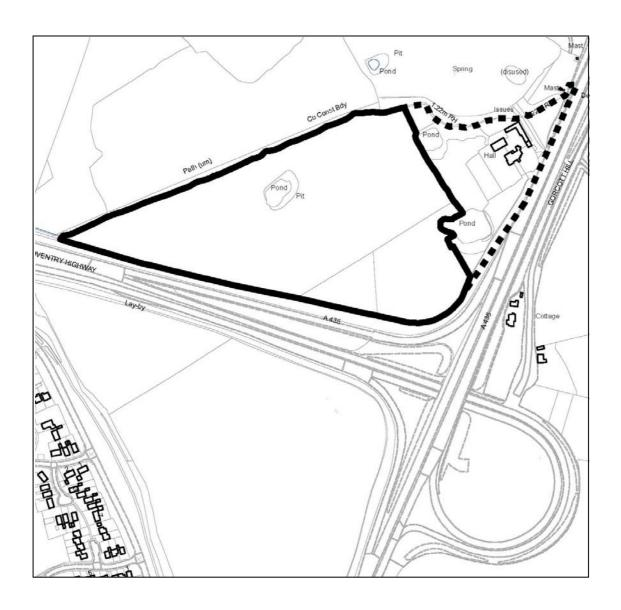
### A. Green Belt

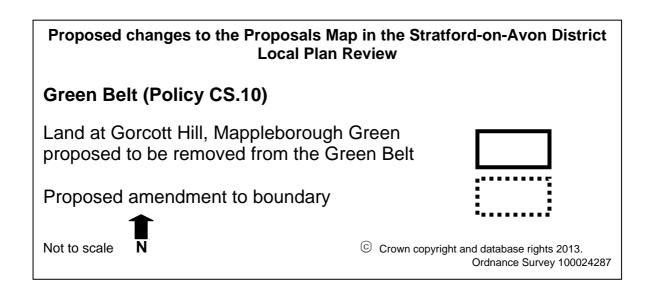




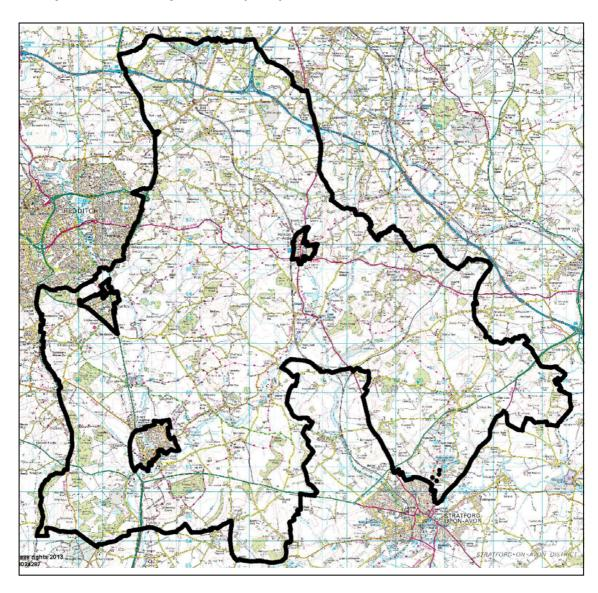


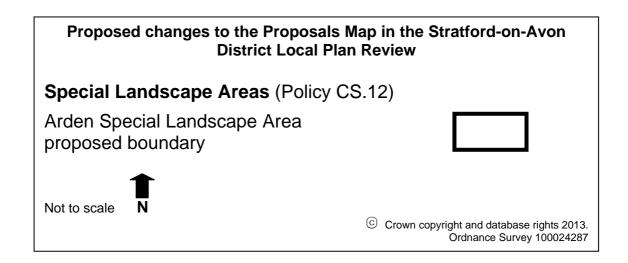


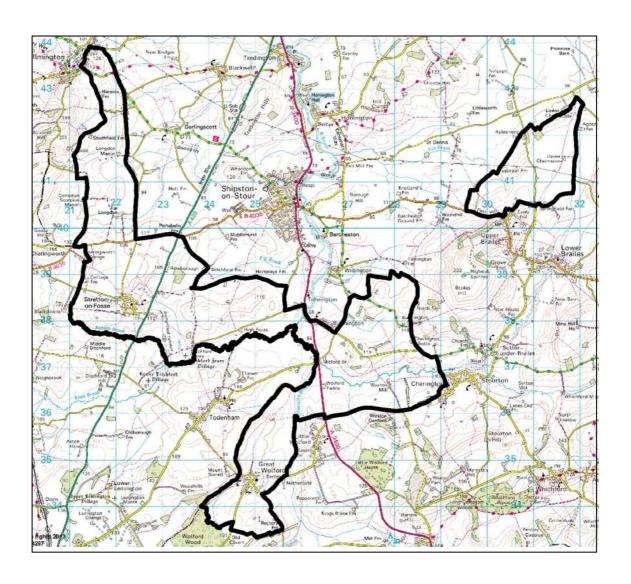


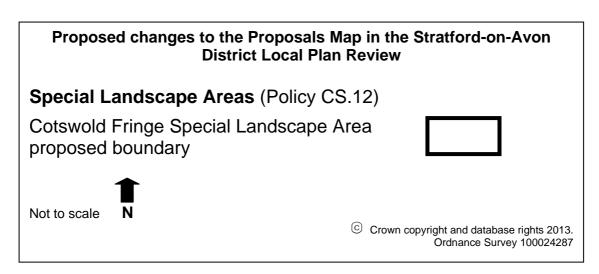


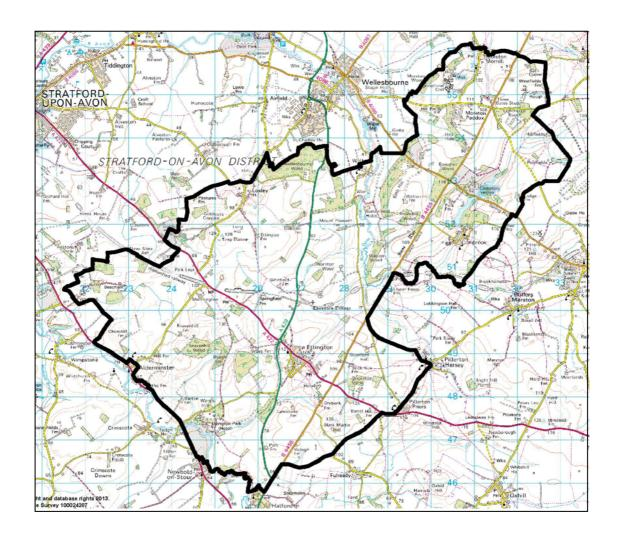
### **B.** Special Landscape Areas (SLA)

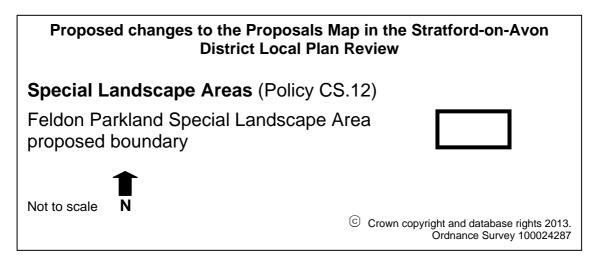


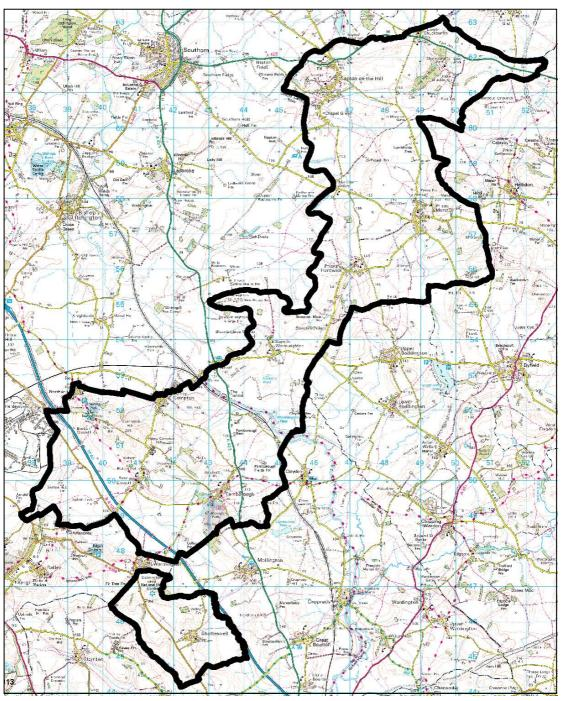


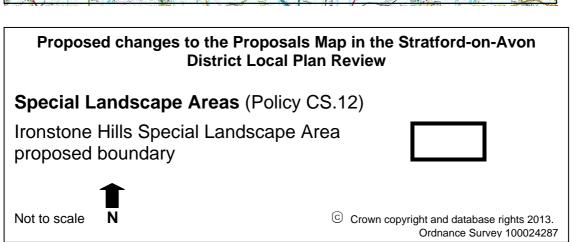




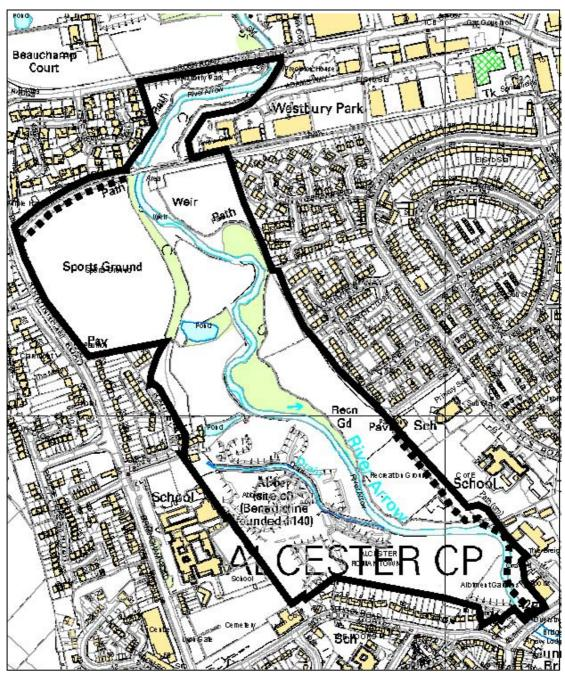


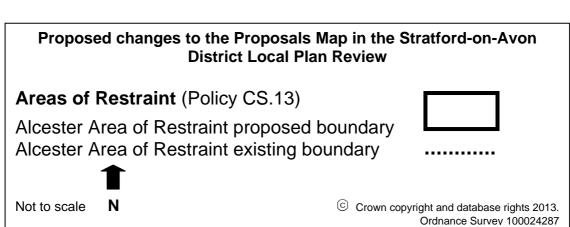


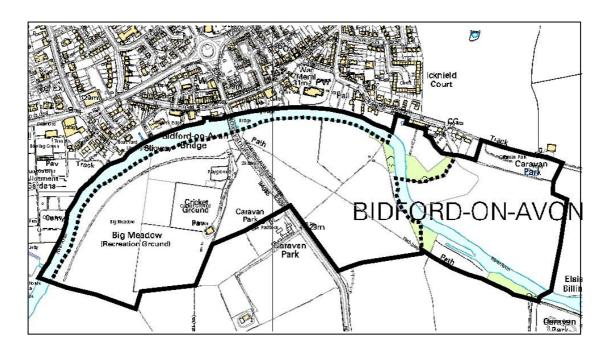


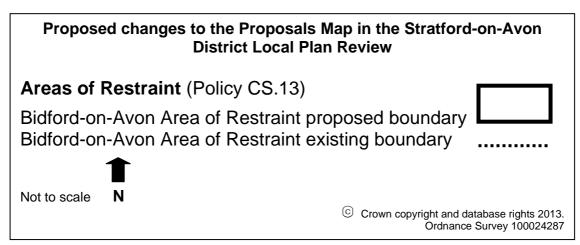


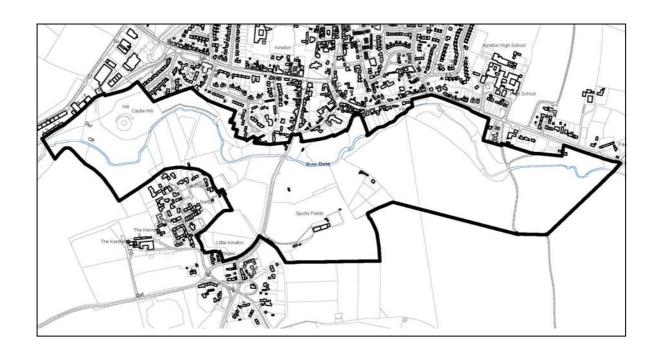
### C. Areas of Restraint (AoR)



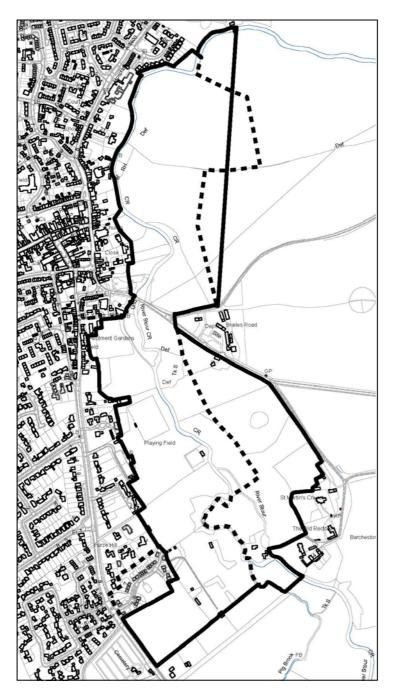




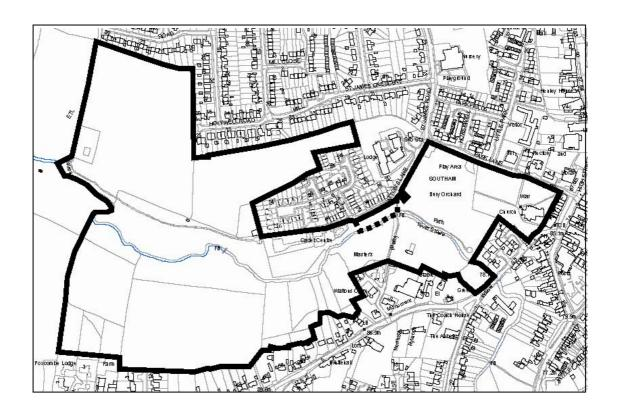




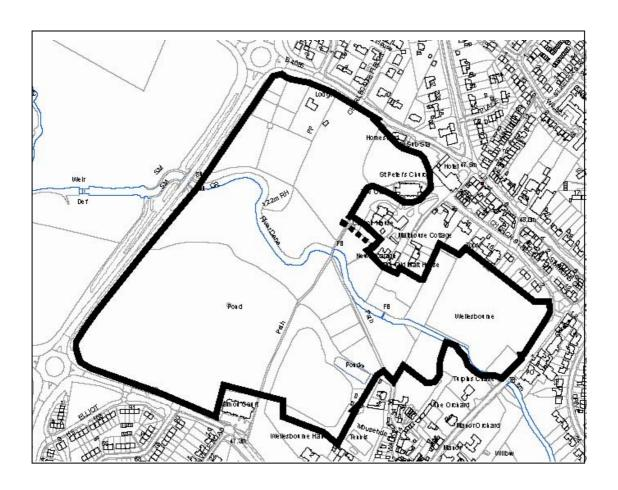
Proposed changes to the Proposals Map in the Stratford-on-Avon District Local Plan Review				
Areas of Restraint (Policy CS.13) Kineton Area of Restraint proposed to	boundary			
Not to scale <b>N</b>	© Crown copyright and database rights 2013. Ordnance Survey 100024287			

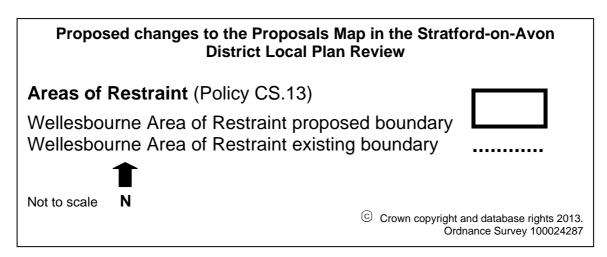


# Proposed changes to the Proposals Map in the Stratford-on-Avon District Local Plan Review Areas of Restraint (Policy CS.13) Shipston-on-Stour Area of Restraint proposed boundary Shipston-on-Stour Area of Restraint existing boundary Not to scale Not to scale Crown copyright and database rights 2013. Ordnance Survey 100024287

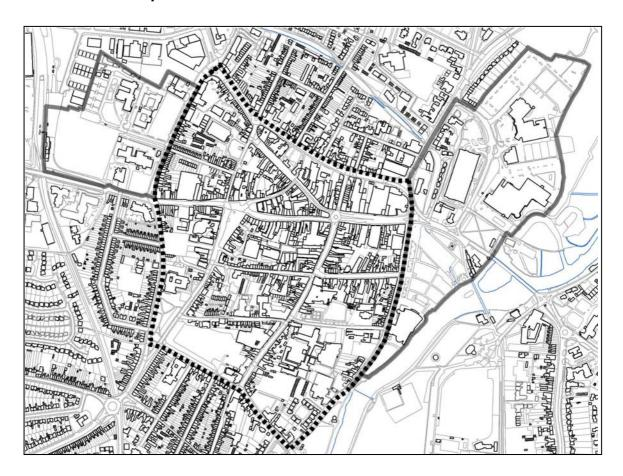


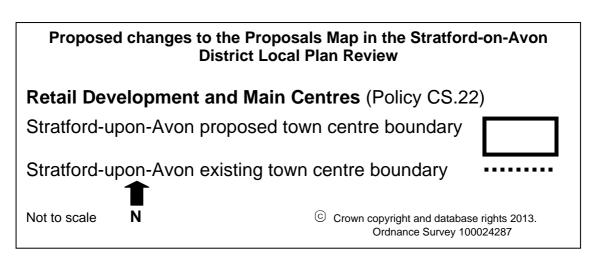
Proposed changes to the Proposals Map in the Stratford-on-Avon District Local Plan Review				
Areas of Restraint (Policy CS.13)  Southam Area of Restraint proposed by Southam Area of Restraint existing bo	•			
Not to scale N	© Crown copyright and database rights 2013. Ordnance Survey 100024287			

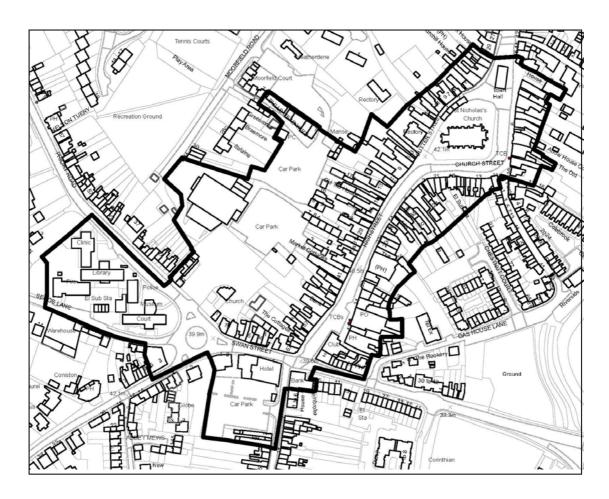


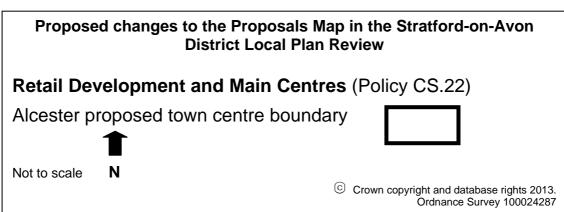


### D. Retail Development and Main Centres



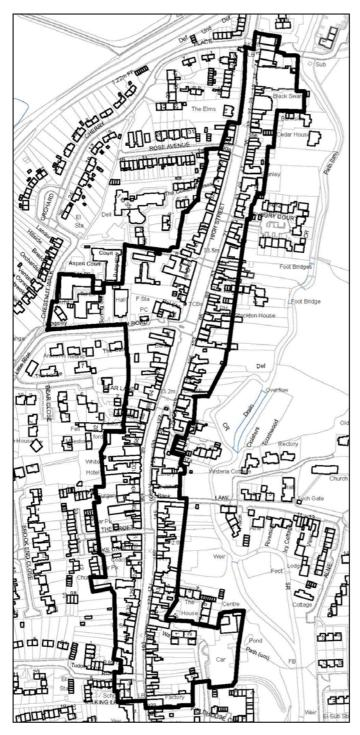




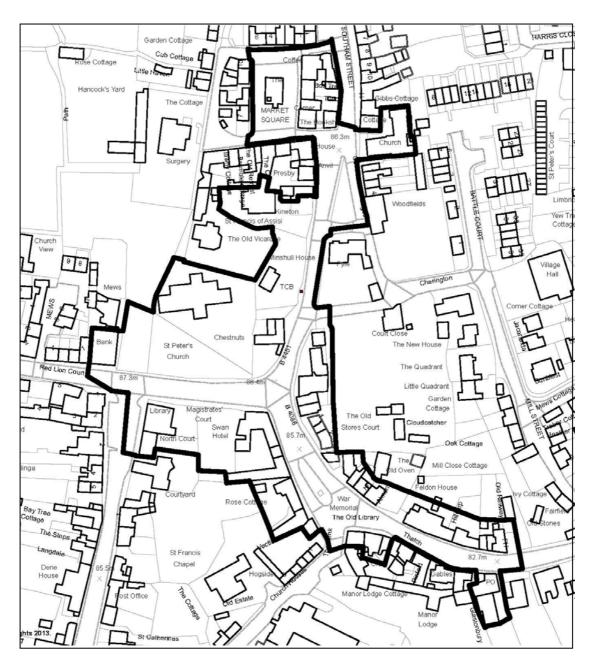


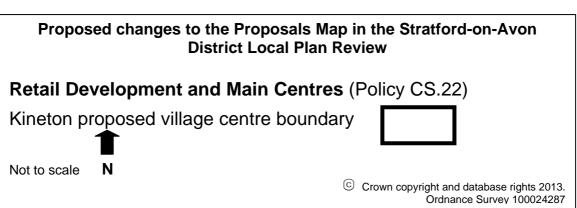


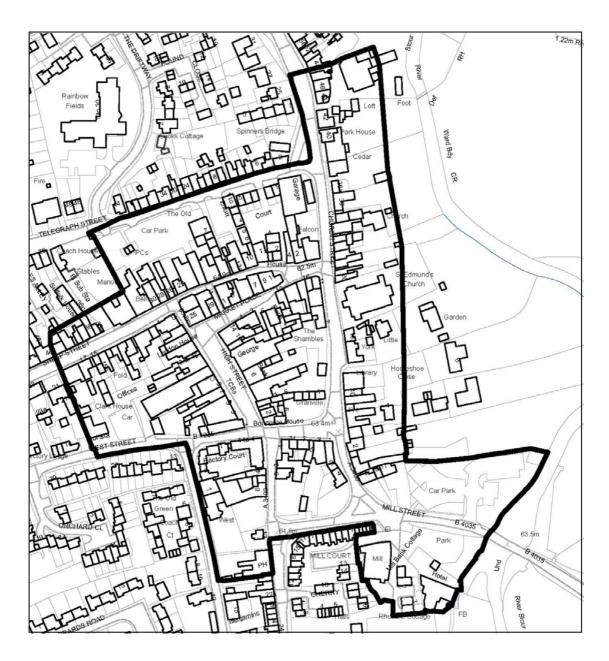
Proposed changes to the Proposals Map in the Stratford-on-Avon District Local Plan Review				
Retail Development and Main Centre	es (Policy CS.22)			
Bidford-on-Avon proposed village centre boundary				
Not to scale N				
	© Crown copyright and database rights 2013. Ordnance Survey 100024287			

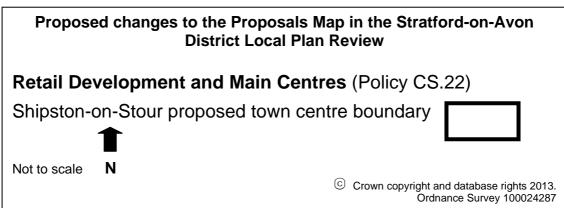


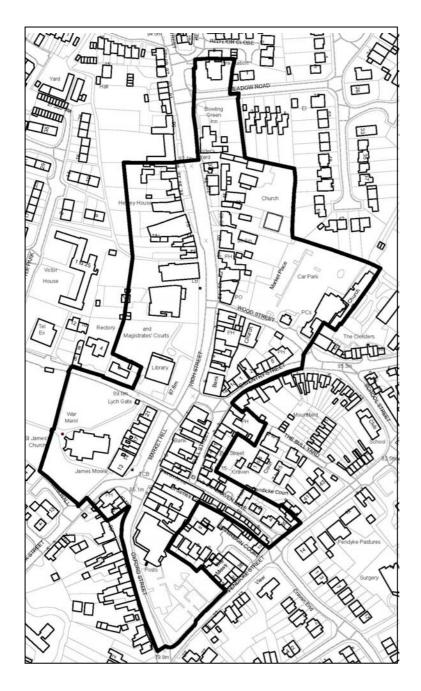
# Proposed changes to the Proposals Map in the Stratford-on-Avon District Local Plan Review Retail Development and Main Centres (Policy CS.22) Henley-in-Arden proposed town centre boundary Not to scale N © Crown copyright and database rights 2013. Ordnance Survey 100024287



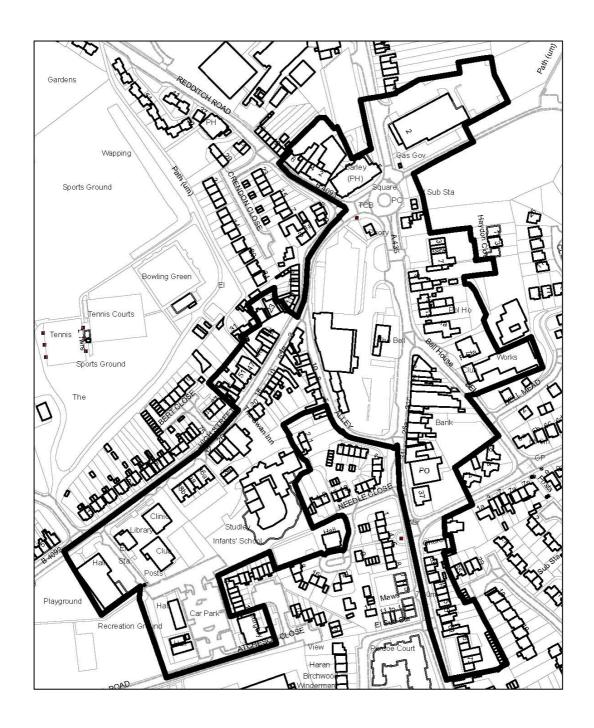


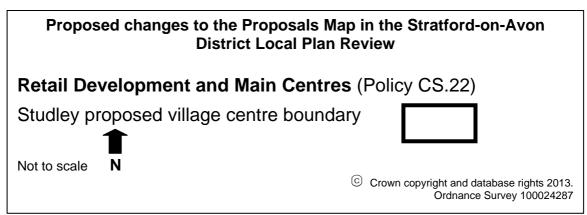


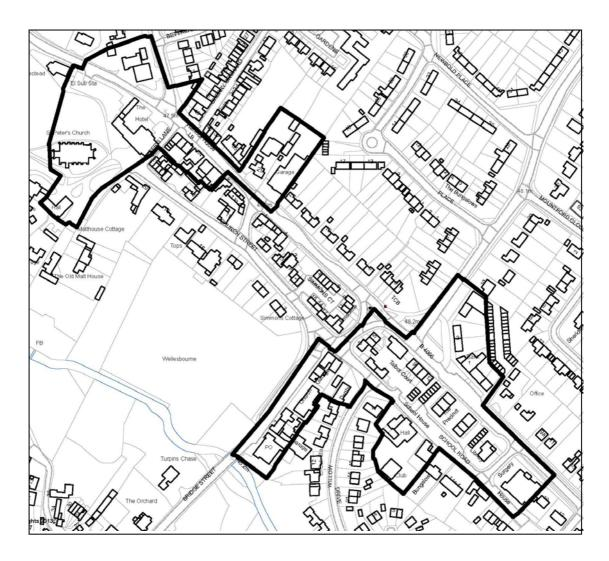


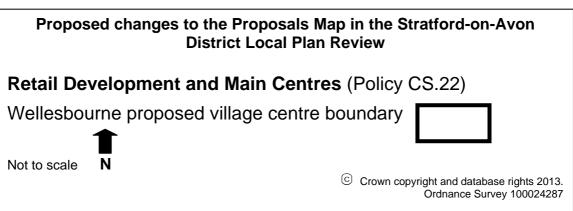


# Proposed changes to the Proposals Map in the Stratford-on-Avon District Local Plan Review Retail Development and Main Centres (Policy CS.22) Southam proposed town centre boundary Not to scale N © Crown copyright and database rights 2013. Ordnance Survey 100024287

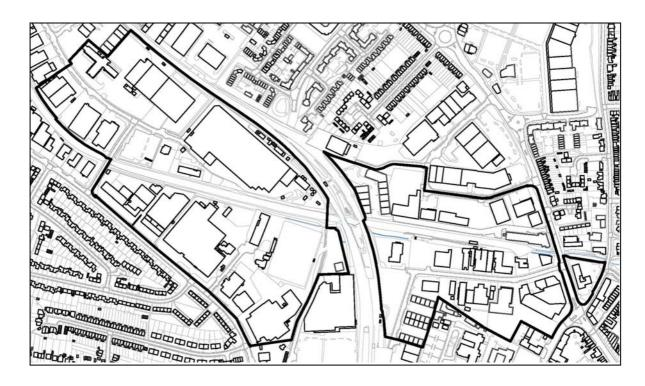


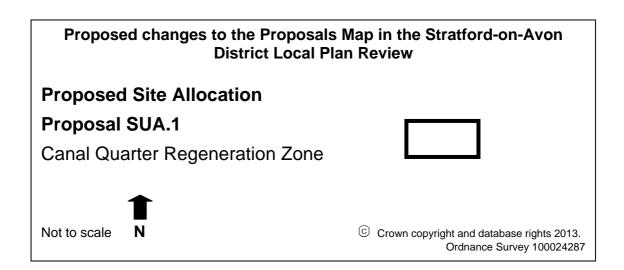


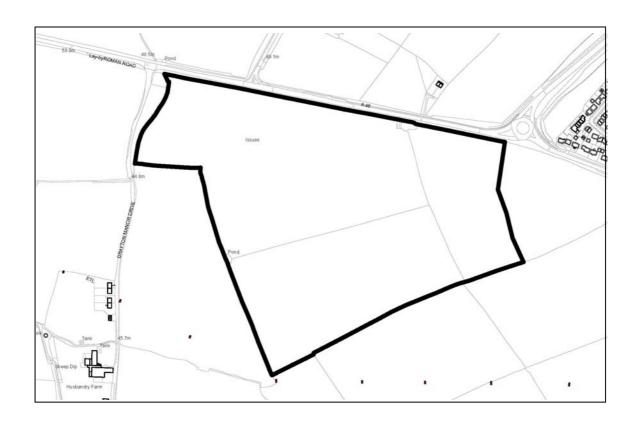


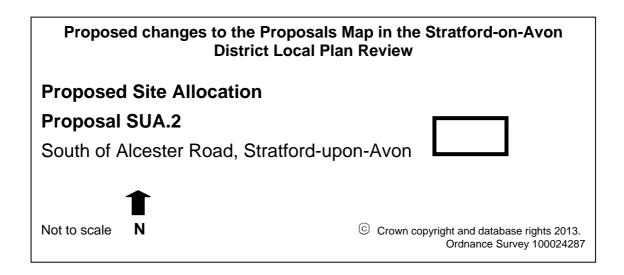


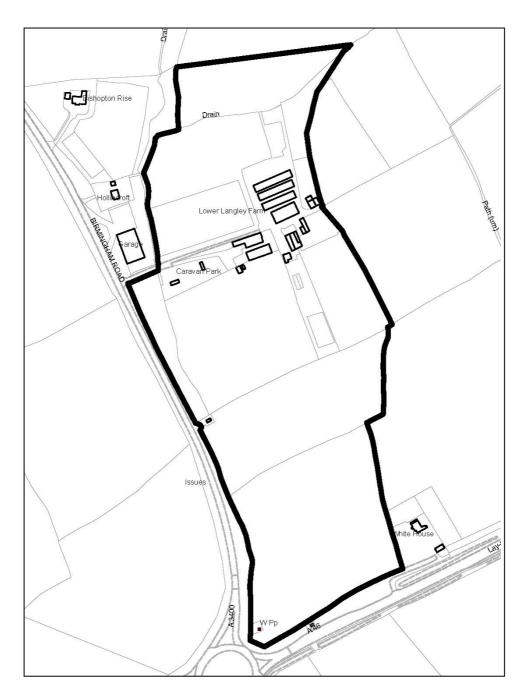
### **E. Proposed Site Allocations Maps**

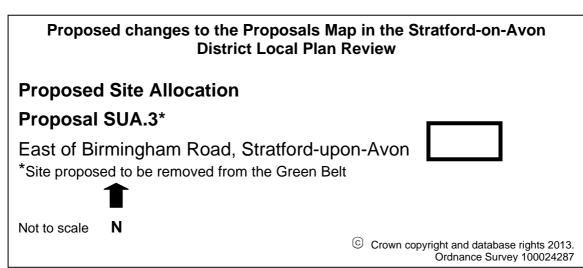


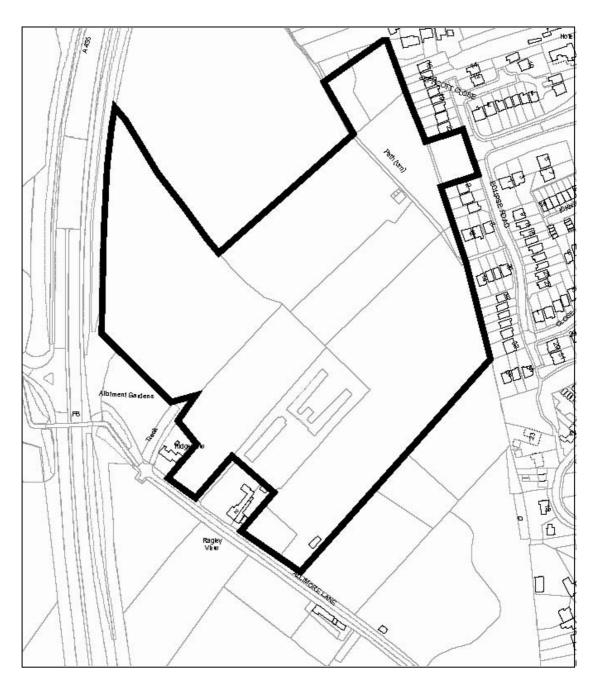


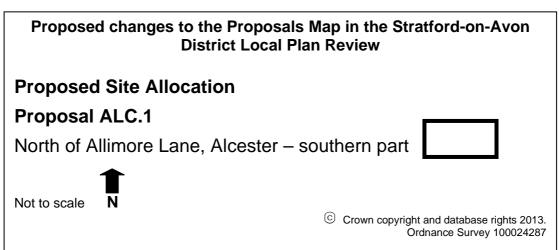


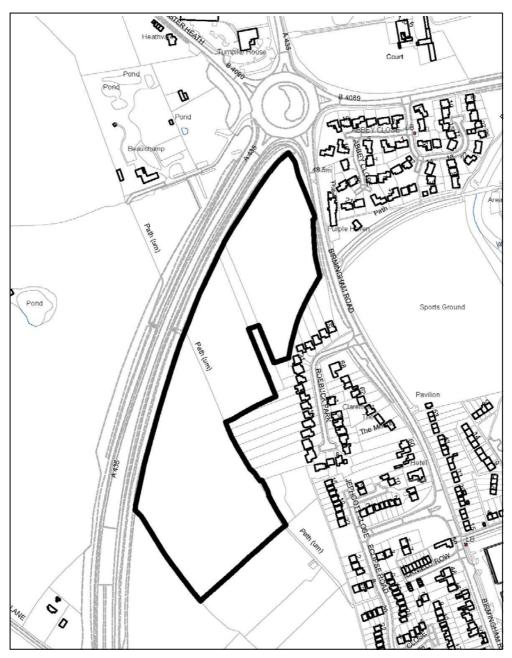


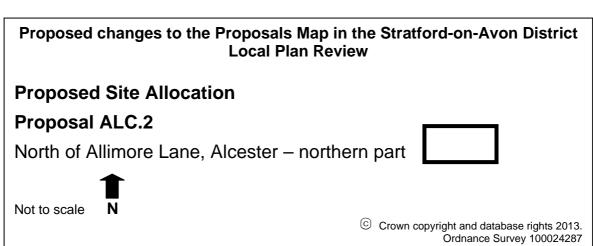


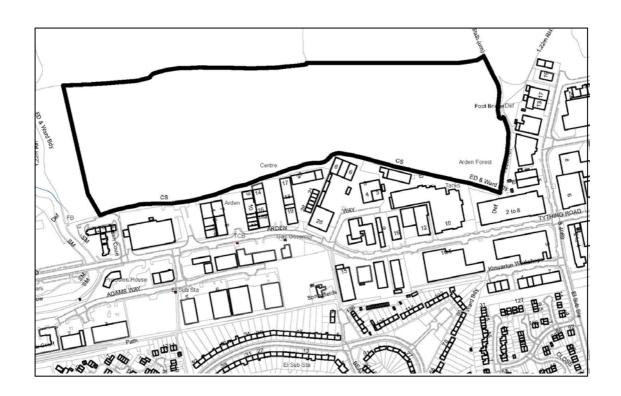


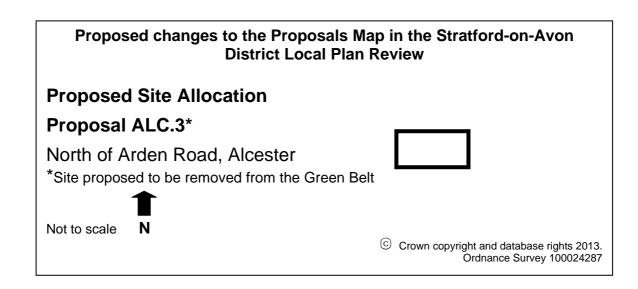


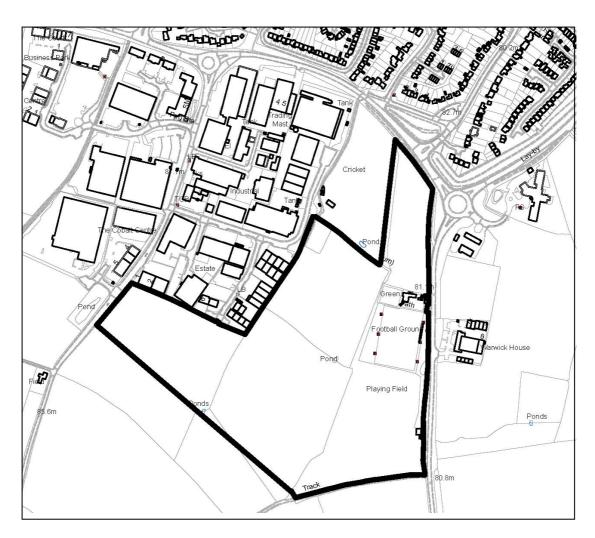


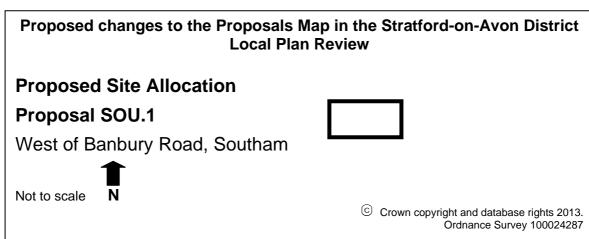




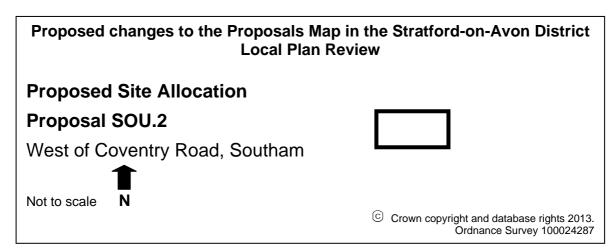


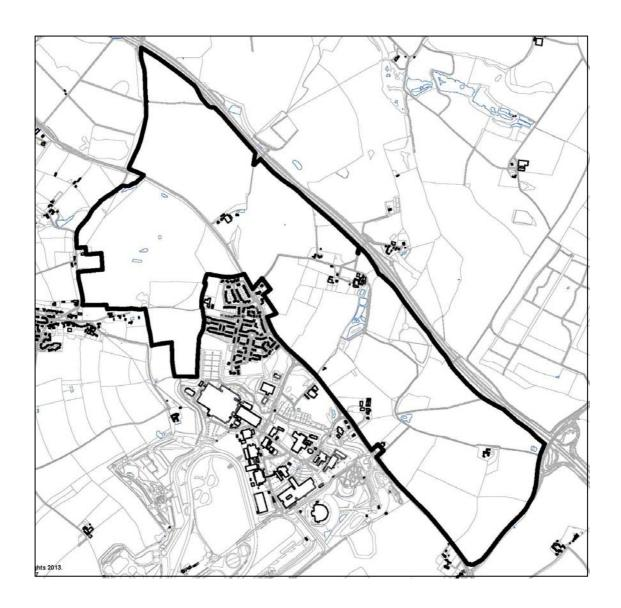


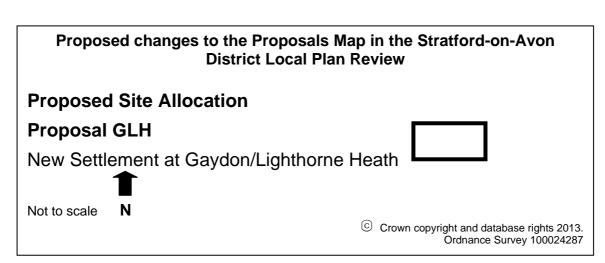


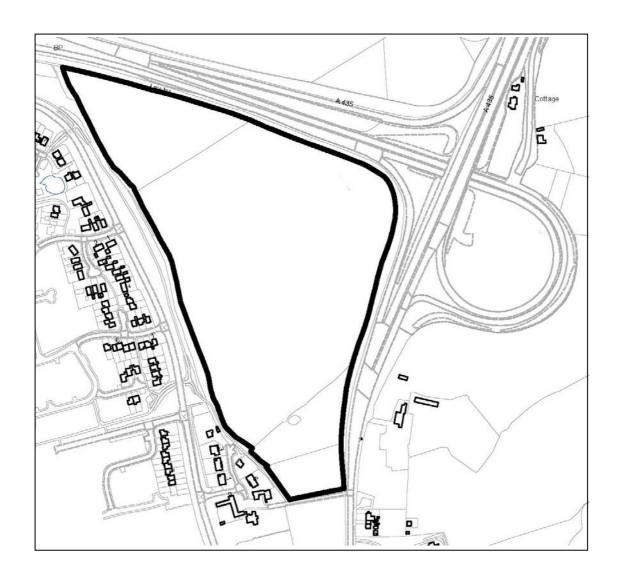


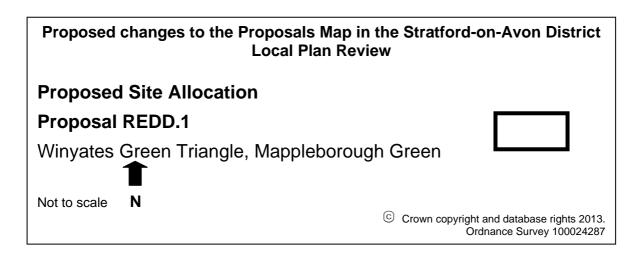


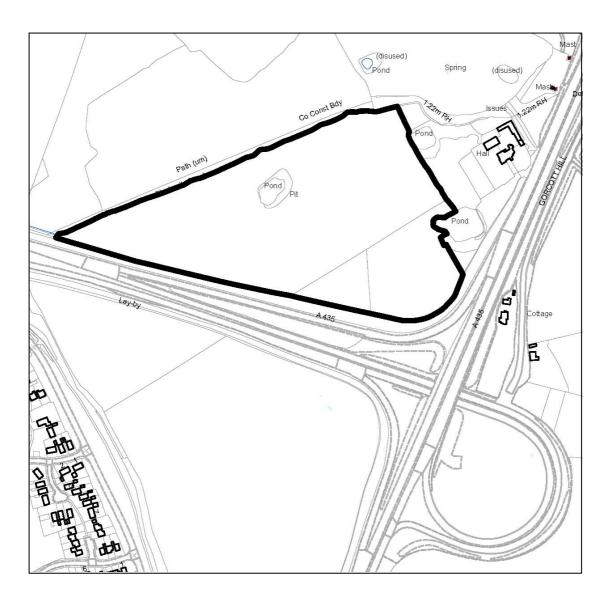


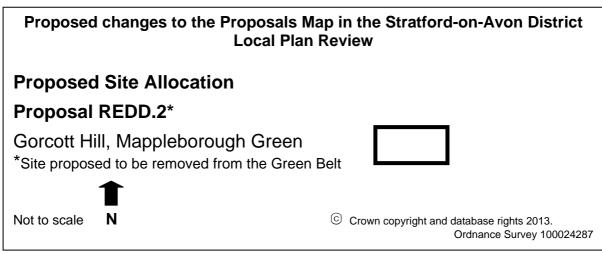












If you find the text in this document difficult to read, we may be able to supply it in a format better suited to your needs.

Telephone 01789 260334



Planning Policy Stratford-on-Avon District Council

Elizabeth House Church Street Stratford-upon-Avon CV37 6HX

01789 260334 planning.policy@stratford-dc.gov.uk